

## PROFESSIONAL EXPERIENCE

# Chris van Rooyen

Chris has 20 years' experience in the management of wildlife interactions with electricity infrastructure. He was head of the Eskom-Endangered Wildlife Trust (EWT) Strategic Partnership from 1996 to 2007, which has received international acclaim as a model of co-operative management between industry and natural resource conservation. He is an acknowledged global expert in this field and has worked in South Africa, Namibia, Botswana, Lesotho, New Zealand, Texas, New Mexico and Florida. Chris also has extensive project management experience and has received several management awards from Eskom for his work in the Eskom-EWT Strategic Partnership. He is the author of 15 academic papers (some with co-authors), co-author of two book chapters and several research reports. He has been involved as ornithological consultant in more than 100 power line and 25 wind generation projects. Chris is also co-author of the Best Practice for Avian Monitoring and Impact Mitigation at Wind Development Sites in Southern Africa, which is currently (2015) accepted as the industry standard. Chris also works outside the electricity industry and had done a wide range of bird impact assessment studies associated with various residential and industrial developments.

## **Megan Diamond**

Megan completed a Bachelor of Science degree in Environmental Management from the University of South Africa and has been involved in conservation for 18 years. She has ten years' experience in the field of bird interactions with electrical infrastructure (both linear and footprint) and during this time has completed impact assessments for at least 80 projects. In various roles (including Programme Manager) with the Endangered Wildlife Trust's Wildlife & Energy Programme and the Programme's primary project (Eskom-EWT Partnership) from 2006 to 2013, Megan was responsible for assisting the energy industry and the national utility in minimising the negative impacts (associated with electrical infrastructure) on wildlife through the provision of strategic guidance, risk and impact assessments, training and research. Megan currently owns and manages Feathers Environmental Services and is tasked with providing strategic guidance to industry through the development of best practice procedures and guidelines, reviewing and commenting on methodologies, specialist studies and EIA reports for Renewable Energy projects as well as providing specialist avifaunal input into renewable energy and power line developments within South Africa, elsewhere in Africa and across the globe. In addition, Megan has attended and presented at several conferences and facilitated workshops, as a subject expert, since 2007. Megan is a co-author of the BirdLife South Africa / Endangered Wildlife Trust best practice guidelines for avian monitoring and impact mitigation at proposed wind energy development sites in southern Africa and the Avian Wind Farm Sensitivity Map for South Africa (2015) and played an instrumental role in facilitating the endorsement of these two products by the South African Wind Energy Association (SAWEA), IAIAsa (International Association for Impact Assessment South Africa) and Eskom. In 2011/2012, she chaired the Birds and Wind Energy Specialist Group in South Africa. From 2013 to 2015, Megan chaired the IUCN/SSC Crane Specialist Group's Crane and Powerline Network, a working group comprised of subject matter experts from across the world, working in partnership to share lessons, develop capacity, pool resources, and accelerate collective learning towards finding innovative solutions to mitigate this impact on threatened crane populations.

# **DECLARATION OF INDEPENDENCE**

I, Chris van Rooyen as duly authorised representative of Chris van Rooyen Consulting, and working under the supervision of and in association with Albert Froneman (SACNASP Zoological Science Registration number 400177/09) as stipulated by the Natural Scientific Professions Act 27 of 2003, hereby confirm my independence (as well as that of Chris van Rooyen Consulting) as a specialist and declare that neither I nor Chris van Rooyen Consulting have any interest, be it business, financial, personal or other, in any proposed activity, application or appeal in respect of the Environmental Impact Assessment for the proposed Botswana-South Africa (BOSA) Transmission Interconnection Project, other than fair remuneration for the specialist investigations completed in a professional capacity as specified by the Environmental Impact Assessment Regulations, 2014.

Full Name: Chris van Rooyen Title / Position: Director

# **EXECUTIVE SUMMARY**

# South Africa

In general, the habitat in which the proposed Watershed B substation and the BOSA 400kV power line corridor (Option C) are located is moderately sensitive from a potential bird impact perspective. The natural habitats are likely to support a diversity of Red List power line sensitive species. However, there is evidence of anthropogenic impacts in the broader area, particularly in the form of urbanisation, mining, cultivation and pastoral activities which is visible in the disturbed state of the natural habitat. The levels of disturbance associated with these land use practices are significant and have therefore had a negative impact on avifaunal diversity and abundance reflected in the low reporting rates for the majority of the power line sensitive Red List species.

Potential impacts affecting Red List avifauna requiring mitigation, relating to the construction and operation of the proposed power line include:

- Mortality due to collision of large terrestrial birds, vultures and waterbirds with the overhead power line during the operational phase; and
- Displacement as a result of habitat transformation and disturbance during the construction of the powerline.

The impact of the mortality of Red List avifauna due to collisions with the powerline is rated as Moderate negative pre-mitigation, but it can be reduced to Low negative after the application of mitigation measures. Mitigation measures include the following:

- High risk sections of power line must be identified by a qualified avifaunal specialist during the construction phase via a walk-through, once the tower positions have been finalized.
- If power line marking is required, bird flight diverters must be installed on the full span length on each of the conductors according to the Eskom Guidelines (see Appendix 4).
- Light and dark colour devices must be alternated so as to provide contrast against both dark and light backgrounds respectively. These devices must be installed as soon as the conductors are strung.
- The powerline should be inspected once a year for a minimum of two years by the avifaunal specialist to establish if there is any significant collision mortality, which may require the marking of additional sections. Thereafter the frequency of inspections will be informed by the results of the first two years.

The impact of displacement due to disturbance and habitat destruction is rated as Low negative, and it can be further reduced to Very Low – negative through the application of mitigation measures. Mitigation measures include the following:

- Measures to control noise and dust should be applied according to current best practice in the industry.
- Maximum use should be made of existing access roads and the construction of new roads should be kept to a minimum as far as practical.
- The recommendations of the ecological and botanical specialist studies must be strictly implemented, especially as far as limitation of the construction footprint and rehabilitation of disturbed areas is concerned.

Prior to construction commencing, a walk-through should be performed by the avifaunal specialist to record any large raptor nests that could be impacted by the construction of the proposed powerline. Should any nests be recorded, it would require management of the potential impacts on the breeding birds once construction commences, which would necessitate the involvement of the avifaunal specialist, and the Environmental Control Officer. An effective communication strategy should be implemented whereby the avifaunal specialist is provided with a construction schedule which will enable him/her to ascertain when and where breeding priority raptors could be impacted by the construction activities. This could then be addressed through the timing of construction activities during critical periods of the breeding cycle, once it has been established that a particular nest is active

The construction and operation of the proposed 400kV powerline should result in manageable impacts on Red List avifauna, provided the recommended mitigation measures are diligently implemented, including the monitoring requirements as detailed in the EMP.

# **Botswana**

In general, the habitat in which the proposed BOSA 400kV power line corridor (Option C) are located is moderately sensitive from a potential bird impact perspective. The natural habitats are likely to support a diversity of Red List power line sensitive species. However, there is evidence of anthropogenic impacts in the broader area, particularly in the form of urbanisation, cultivation and pastoral activities which is visible in the disturbed state of the natural habitat. The levels of disturbance associated with these land use practices are significant and have therefore had a negative impact on avifaunal diversity and abundance reflected in the low reporting rates for the majority of the power line sensitive Red List species.

Potential impacts affecting Red List avifauna requiring mitigation, relating to the construction and operation of the proposed power line include:

- Mortality due to collision of large terrestrial birds, vultures and waterbirds with the overhead power line during the operational phase; and
- Displacement as a result of habitat transformation and disturbance during the construction of the powerline.

The impact of the mortality of Red List avifauna due to collisions with the powerline is rated as Moderate negative pre-mitigation, but it can be reduced to Low negative after the application of mitigation measures. Mitigation measures include the following:

- High risk sections of power line must be identified by a qualified avifaunal specialist and a representative
  of BirdLife Botswana during the construction phase via a walk-through, once the tower positions have
  been finalized.
- If power line marking is required, bird flight diverters must be installed on the full span length on each of the conductors according to the Botswana Power Corporation guidelines, (or Eskom Guidelines, if the former have not yet been developed (see Appendix 4).
- Light and dark colour devices must be alternated so as to provide contrast against both dark and light backgrounds respectively. These devices must be installed as soon as the conductors are strung.
- The powerline should be inspected once a year for a minimum of two years by a representative of BirdLife
   Botswana establish if there is any significant collision mortality, which may require the marking of

additional sections. Thereafter the frequency of inspections will be informed by the results of the first two years.

The impact of displacement due to disturbance and habitat destruction is rated as Low negative, and it can be further reduced to Very Low – negative through the application of mitigation measures. Mitigation measures include the following:

- Measures to control noise and dust should be applied according to current best practice in the industry.
- Maximum use should be made of existing access roads and the construction of new roads should be kept to a minimum as far as practical.
- The recommendations of the ecological and botanical specialist studies must be strictly implemented, especially as far as limitation of the construction footprint and rehabilitation of disturbed areas is concerned.
- Prior to construction commencing, a walk-through should be performed by the avifaunal specialist and a representative of BirdLife Botswana to record any large raptor nests that could be impacted by the construction of the proposed powerline. Should any nests be recorded, it would require management of the potential impacts on the breeding birds once construction commences, which would necessitate the involvement of the avifaunal specialist, BirdLife Botswana and the Environmental Control Officer. An effective communication strategy should be implemented whereby the avifaunal specialist is provided with a construction schedule which will enable him/her to ascertain when and where breeding priority raptors could be impacted by the construction activities. This could then be addressed through the timing of construction activities during critical periods of the breeding cycle, once it has been established that a particular nest is active

The construction and operation of the proposed 400kV powerline should result in manageable impacts on Red List avifauna, provided the recommended mitigation measures are diligently implemented, including the monitoring requirements as detailed in the EMP.



# **TABLE OF CONTENTS**

1	INTRODUCTION	10
1.1	Background	10
1.2	Selection of a Preferred Power Line Alternative	10
2	BRIEF	12
3	STUDY APPROACH	13
3.1	Sources of information	13
3.2	Methods	14
3.3	Assumptions & limitations	14
4	STUDY AREA	17
4.1	Important Bird Areas (IBAs)	17
4.2	Coordinated Waterbird Count (CWAC) Data (South Africa only)	20
4.3	Description of bird habitat classes	20
4.4	Power line sensitive species potentially occurring in the study area	25
5	DESCRIPTION OF EXPECTED IMPACTS	29
5.1	Electrocutions	29
5.2	Collisions	29
5.3	Displacement due to habitat transformation and disturbance	33
6	ASSESSMENT OF POTENTIAL IMPACTS	34
6.1	South Africa	35
6.2	Botswana	38
7	ENVIRONMENTAL MANAGEMENT PLAN (EMP)	42
8	CONCLUSIONS	46
9	REFERENCES	48
APP	ENDIX 1: BIRD HABITATS	52
APP	ENDIX 2: SPECIES LIST	58
APP	ENDIX 3: IMPACT ASSESSMENT METHODOLOGY	65
APP	ENDIX 4: ESKOM MITIGATION GUIDELINES	70

t Addeddinent Glady.	Dotswaria-30ui	III AIIICA (BOSA	) Transmission	merconnectio	iii Fiojeci

## 1 INTRODUCTION

# 1.1 Background

Over the last decade, excess electricity generation across the Southern African Development Community (SADC) region has diminished quite substantially and many regional transmission lines are now congested. In order to provide a high-quality supply of electricity to meet the ever-increasing needs of its end users and stimulate regional development and economic growth, the Southern African Power Pool (SAPP) is tasked with coordinating the activities of power utilities in the SADC region and facilitating the development of new generation and transmission facilities.

One of the identified and planned initiatives is the Botswana-South Africa (BOSA) Transmission Interconnection Project, which requires the construction of approximately 220 km of 400kV transmission power line between the existing Isang substation, located approximately 40km north of Gaborone in Botswana and the proposed Watershed B substation in South Africa's North-West Province. The construction of the proposed power line will support the restructuring and strengthening of a high voltage transmission system to improve and intensify power transfers, stability and regional trade within the SAPP network.

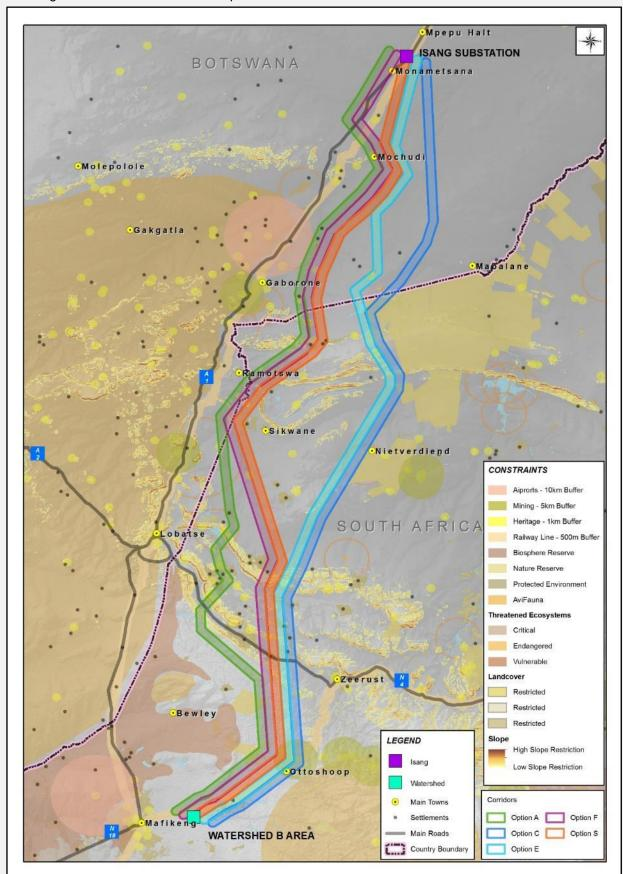
The SAPP Coordination Centre (on behalf of Eskom of South Africa and Botswana Power Corporation of Botswana), as the designated project coordinator and contracting authority, has appointed Aurecon South Africa (Pty) Ltd (hereinafter referred to as Aurecon) as the lead consultant to provide advisory services that will encompass the project development cycle, including the necessary Environmental and Social Impact Assessments for the proposed BOSA Transmission Interconnection Project. Aurecon has appointed Chris van Rooyen Consulting to compile this specialist avifaunal assessment report that details the sensitive bird habitats within the study area and the potential bird related impacts associated with the proposed power line project.

#### 1.2 Selection of a Preferred Power Line Alternative

Identifying suitable power line route alternatives from one point to another is an essential component of any power line development project. Ideally, the routing for an overhead electricity transmission line should follow a straight line, traverse over flat terrain with no obstacles and avoid sensitive areas or other constraints. Since meeting all these criteria is seldom possible, selecting the best route must aim to minimise the impacts on the environment and people, while accommodating the technical and financial challenges.

During the inception phase, the project team followed a structured, systematic and comprehensive process that would enable the identification of a range of potential route alignment corridors. Several factors that typically influence the selection of potential transmission line routes (i.e. the presence of towns, settlements, other infrastructure, protected areas, waterbodies, land cover, places of interest, contours and environmental and heritage constraints) were considered and used to inform potential route alignment corridors. Nineteen potential sites were identified. Further analysis resulted in five corridors (Figure 1) being selected as the most viable corridors, that were evaluated during a Multi Criteria Decision Making (MCDM) workshop, held on 25 May 2016. The MCDM process prioritised the five corridor options against a set of criteria, considered to have most relevance to the selection of the route alignment corridors based on specialist input. The criteria were grouped into four main categories (i.e. Technical, Environmental, Social and Strategic) and weighted

accordingly to ensure that those criteria considered to be more important in terms of site selection were given more significance in the site selection process.



**Figure 1.** Regional map detailing the location of the five corridor options evaluated in the MCDM process (Aurecon, 2016)

One of the main considerations for high voltage lines is possible bird collision impacts with the overhead conductors and earth wires. Breeding, roosting and feeding areas and migration routes all influence where high avifaunal activity is likely to occur and which areas will be most sensitive in terms of avifauna. An avian sensitivity map was compiled prior to the MCDM workshop detailing 1) no-go areas which should be avoided i.e. vulture colonies, nest locations, Important Bird Areas, vulture restaurants and water bodies and 2) areas of high sensitivity which should be avoided if possible i.e. protected areas and high vulture flight activity. These areas are delineated in Figure 1, in addition to other environmental, technical and social constraints. During the MCDM workshop, the following areas of high avifaunal activity were considered when ranking the corridor options in their order of preference (Table 1.1):

- · Proximity to vulture breeding areas
- Proximity to Important Bird Areas (IBAs)
- Proximity to dams (avifaunal focal points)
- Proximity to vulture restaurants (avifaunal focal points)
- · Proximity to protected areas

Table 1.1: Preference ratings per category and criterion 1=most favoured and 5=least favoured (Aurecon, 2016)

Category	Criteria	Α	С	E	F	S	
	Te1. Slope	3	1	1	2	2	
Technical (Inc.	Te2. Access	3	1	1	2	2	
Financial)	Te3. Length	5	1	2	4	3	
	Te4. Width	1	2	2	3	3	
Environmental	En1. Biodiversity	4	2	1	3	3	
Liviioiiiieitai	En3. Avifauna	3	1	1	2	2	
	So1. Heritage	5	4	1	3	2	
Social	So2. Compensation	5	1	2	4	3	
Cociai	So3. Social	5	1	2	4	3	
	So4. Visual	5	1	2	4	3	
Strategic	St1. Proximity	2	1	1	2	2	

Based on the evaluation of each of the abovementioned criteria, the resultant combined relative priority score and the preference ranking assigned to each of the five corridor options, corridor Option C emerged as the preferred alternative for more detailed assessment.

## 2 BRIEF

The terms of reference for this assessment report are as follows:

- Describe the affected environment and avifauna in the broader area, with a particular focus on regionally and globally Red List species.
- Identify and discuss potential impacts of the proposed project on regionally and globally Red List avifauna during construction and operation.
- Identify information gaps and limitations.
- Discuss and assess the potential impacts of the proposed powerline on birds.
- Suggest mitigation measures to reduce the potential impacts, and
- Identify actions to be included in the construction and operational Environmental Management Plans.

# 3 STUDY APPROACH

#### 3.1 Sources of information

This study made use of the following data sources:

- Bird distribution data of the South African Bird Atlas 2 (SABAP 2) was obtained from the Animal Demography Unit of the University of Cape Town, as a means to ascertain which species occur within the broader area i.e. within a block consisting of 189 pentad grid cells within which the study area is situated. A pentad grid cell covers 5 minutes of latitude by 5 minutes of longitude (5'x 5'). Each pentad is approximately 8 x 7.6 km. Between 2007 and 2015, a total of 725 full protocol cards (i.e. 725 bird surveys lasting a minimum of two hours each) have been completed for the study area and its immediate surrounds;
- The Southern African Bird Atlas 1 (SABAP1) (Harrison *et al.* 1997) was used as a supplementary source of information in that it provided information on the historical occurrence of birds in the study area;
- Bird Atlas of Botswana (Penry, 1994) was consulted as a supplementary source of information in that it provided information on the historical occurrence of birds in the study area;
- The Important Bird Areas project data was consulted to get an overview of important bird areas (IBAs) and species diversity in the South African portion of the study area (Marnewick et al. 2015 and Barnes, 1998);
- The BirdLife International (2017) Country profile: Botswana was consulted for information on Important Bird Areas in the Botswana portion of the study area.
- The Co-ordinated Waterbird Count (CWAC) data was consulted to determine if large concentrations of water birds, associated with South African wetlands, may occur within the study area (http://cwac.adu.org.za/).
- The conservation status of all species considered likely to occur in the area was determined as per the most recent iteration of the 2015 Eskom Red Data Book of Birds of South Africa, Lesotho and Swaziland (Taylor et al. 2015) and the IUCN Red List of Threatened Species (http://www.iucnredlist.org/) and the most recent and comprehensive summary of southern African bird biology (Hockey et al. 2005). This information was further supplemented with the draft Red Data List of Birds in Botswana, compiled by the Botswana Bird Club (Tyler & Borello 2000).
- Vulture movement data for the area, received from VULPRO, dated 2013 to 2016;
- The power line bird mortality incident database of the Endangered Wildlife Trust (1996 to 2007) was consulted to determine which of the species occurring in the study area are typically impacted upon by power lines (Jenkins et al. 2010);
- Data on vegetation types in the study area was obtained from the Vegetation Map of South Africa, (Mucina & Rutherford 2006) and the Provisional Vegetation Map of Botswana (Weare & Yalala, 2009);

- High resolution Google Earth ©2016 imagery was used to further examine the micro habitats within the study area:
- The status of biodiversity in Botswana was obtained from the Selected Botswana Biodiversity Indicators 2011 (Botswana Government, 2012);
- Personal observations, especially experience from other projects which the authors have completed in both South Africa and Botswana since 1996, have also been used to supplement the data that is available from SABAP2, and has been used extensively in forming a professional opinion of likely bird/habitat associations; and
- Maps and shapefiles detailing the location of the proposed power line corridor option C were obtained from Aurecon.
- Detailed information on the bird habitats along the proposed alignment was collected during a two-day field investigation on 26 and 27 July 2017.
- Detailed aerial imagery of a LiDAR aerial survey for a 2km corridor along the entire route was obtained from Aurecon.

#### 3.2 Methods

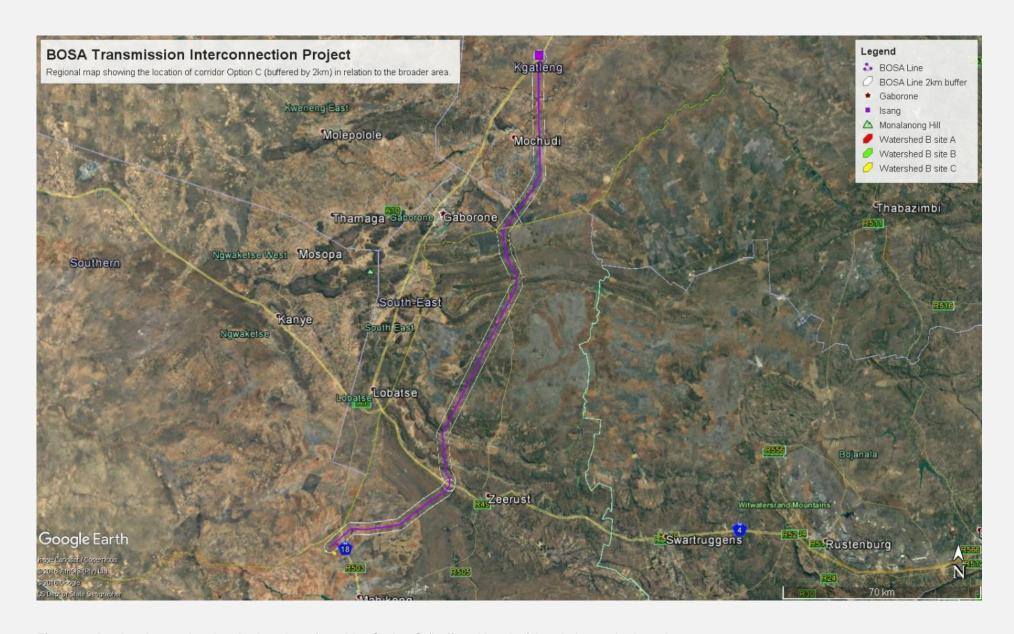
The following methodology was employed to compile this report:

- The study area was defined as a 2km buffer around the proposed corridor (Figure 2). The broader area refers to an area of approximately 50km around the proposed alignment.
- The various data sets listed above were collected and examined at a desktop level to determine the location and abundance of sensitive avifauna that may be vulnerable to the impacts associated with the proposed power line development, with particular focus on threatened species.
- Bird habitat classes, particularly those areas where high avifaunal activity is likely to occur, were identified
  using various GIS (Geographic Information System) layers, LiDAR aerial imagery and Google Earth
  ©2016 imagery, and ground-truthed as far as possible during the field inspection.
- The impacts of the proposed development on birds were predicted on the basis of experience in gathering and analysing data on avian impacts with various forms of linear infrastructure and developments in southern Africa since 1996.

# 3.3 Assumptions & limitations

- Coverage by SABAP2 has not been extensive, for the majority of the pentads through which the proposed corridor traverses. Only two pentads have been surveyed on multiple occasions with a total of 125 and 134 full protocol data cards being completed for each pentad respectively. Although an additional seven pentads have been surveyed on 15 or more occasions, sufficient data is not yet readily available for the remainder of the 180 pentads. During the EIA phase a site visit was conducted whereby the status of the available avifaunal habitats were confirmed as far as possible.
- The authors have worked extensively on avifaunal impact assessments in various parts of southern Africa since 1996. Personal observations and past experience have therefore been used to supplement the secondary data sources and in identifying likely bird/habitat associations related to the proposed BOSA Transmission Interconnection Project.
- Predictions in this study are based on experience of these and similar species in different parts of southern Africa. Bird behaviour can never be entirely reduced to formulas that will hold true under all circumstances.
   Therefore, professional judgment based on extensive field experience, played an important role in this

should also be noted dy of published resea		as nas soon won	. 300010110



**Figure 2:** Regional map showing the location of corridor Option C (buffered by 2km) in relation to the broader area. *Proposed BOSA 400kV power line corridor Option C = purple line*2km Buffer = white polygon

## 4 STUDY AREA

# 4.1 Important Bird Areas (IBAs)

Some sites are exceptionally important for maintaining the taxa dependent upon the habitats and ecosystems in which they occur. Vigorous protection of the most critical sites is one important approach to conservation. Many species may be effectively conserved by this means. Patterns of bird distribution are such that, in most cases, it is possible to select sites that support many species. These sites, carefully identified on the basis of the bird numbers and species complements they hold, are termed Important Bird Areas (IBAs) (Marnewick *et al.* 2015). IBAs are selected such that, taken together, they form a network throughout the species' biogeographic distributions. IBAs are key sites for conservation – small enough to be conserved in their entirety and often already part of a protected-area network.

## 4.1.1 South Africa

The proposed BOSA 400kV power line does not traverse an IBA. However, one IBA does occur within the broader area i.e. the Botsalano Nature Reserve (SA024).

Botsalano Nature Reserve is located approximately 40km north of central Mahikeng, near the border with Botswana and is the closest IBA to the proposed power line (approximately 15km). Habitat within the reserve consists of elements of both the Grassland and the Savanna biomes and consequently support both grassland and woodland dependent bird species. The area is of particular interest from an ornithological point of view as it is one of very few reserves in South Africa that holds the western population of the Short-clawed Lark Certhilauda chuana. It is also one of the few reserves in which Melodious Lark Mirafra cheniana can be found. The open grassland flats are also known to periodically support Yellow-throated Sandgrouse Pterocles gutturalis. The surrounding woodland-grassland mosaic is known to hold Secretarybird Sagittarius serpentarius, Kori Bustard Ardeotis kori and a diversity of small woodland passerines e.g. Monotonous Lark Mirafra passerina, Pied Babbler Turdoides bicolor, White-throated Robin-chat Cossypha humeralis, Kalahari Scrub Robin Erythropygia paena, Burnt-necked Eremomela Eremomela usticollis, Barred Wren-Warbler Calamonastes fasciolatus, Marico Flycatcher Melaenornis mariquensis, Crimson-breasted Shrike Laniarius atrococcineus, Southern White-crowned Shrike Eurocephalus anguitimens, Burchell's Scaly-feathered Finch Sporopipes squamifrons, Starling *Lamprotornis* australis, Waxbill Uraeginthus granatinus, Black-faced Waxbill Estrilda erythronotos, Shaft-tailed Whydah Vidua regia. Dusky Lark Pinarocorys nigricans and Tinkling Cisticola Cisticola rufilatus. The reserve's proximity to Botswana, with its extensive rural landscape management, means that a number of globally threatened species regularly occur within the reserve i.e. Lappet-faced Vulture Torgos tracheliotus (five active nests were spotted during the aerial count in mid-August 2014), breeding White-backed Vulture Gyps africanus, as well as Cape Vulture Gyps coprotheres. raptors feature prominently, with Martial Eagle Polemaetus bellicosus, Bateleur Terathopius ecaudatus, Tawny Eagle Aquila rapax, Wahlberg's Eagle Aquila wahlbergi, African Hawk Eagle Aquila spilogaster, Brown Snake Eagle Circaetus cinereus, Black-chested Snake Eagle Circaetus pectoralis and Lanner Falcon Falco biarmicus all occurring in good numbers (Marnewick et al. 2015).

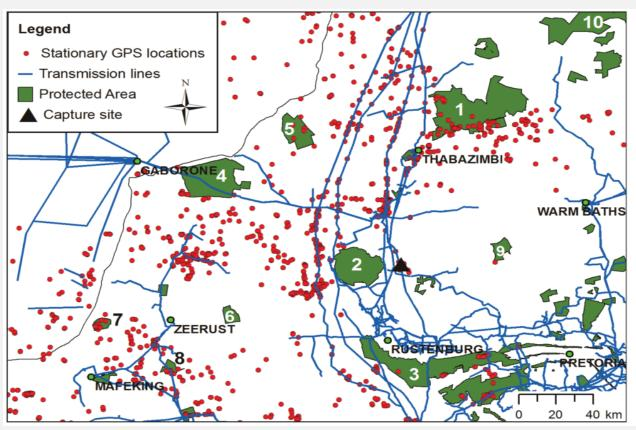
#### 4.1.2 Botswana

The proposed BOSA 400kV power line does not traverse an IBA in Botswana. However, two IBAs do occur within the broader area i.e. Mannyelanong Hill (BW007) and the southeast Botswana site (BW011) located between 15km and 50km west of the proposed BOSA 400kV power line.

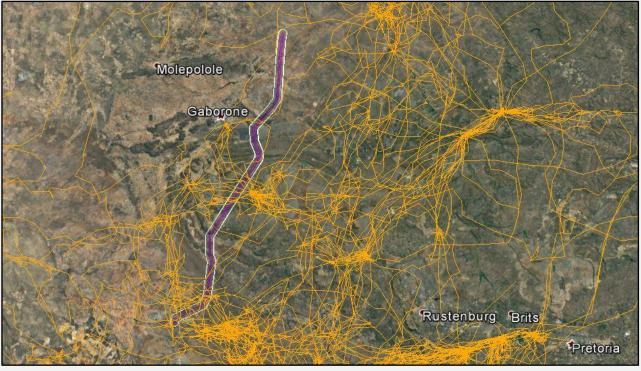
Mannyelanong Hill lies south-east of the village of Otse in the hardveld of south-east Botswana, with its undulating plains and scattered rocky hill ranges. The cliff and its lower wooded slope is fenced off to serve as a sanctuary for the important nesting population of Cape Vulture, one of only two localities currently used by this species in Botswana. Despite significant declines (45%) in breeding population numbers between 1963 and 1982, the following decade saw this population stabilise at around 50 pairs breeding per season. The current population consists of about 70 breeding pairs, and is now one of Botswana's largest vulture colonies. One pair of Black Stork *Ciconia nigra* nests on the cliffs; the nest-site has been used in most seasons since 1941. Verreaux's Eagle *Aquila verreauxi* also breeds on the Mannyelanong cliffs, together with Lanner Falcon and Rock Kestrel *Falco rupicolus* (BirdLife International, 2017).

The South-east Botswana IBA is an extensive 750 000ha area that is comprised of Pitsane grasslands as well as mixed savanna, low rolling hills and farmland. This IBA was established on the occurrence of an important population of the restricted-range Short-clawed Lark *Certhilauda chuana*, which is prevalent and locally abundant in the area (approximately 70% of the Botswanan population, comprising 8,000–10,000 birds). In addition, Blue Crane *Anthropoides paradisea* are regularly seen at or near Kgoro Pan and may breed nearby, whilst Lesser Kestrel *Falco naumanni* and Pallid Harrier *Circus macrourus* frequently hunt over the grasslands in the austral summer. Cape Vultures from the breeding colony at Mannyelanong Hill, Kori Bustard, Secretarybird and Black Stork all forage over this area. The site also supports a number of species which occur in Botswana only, or mainly, in this south-east corner; these include Orange River Francolin *Francolinus levaillantoides*, White-bellied Korhaan *Eupodotis cafra* (two records only), Cape Longclaw *Macronyx capensis* and Long-tailed Widowbird *Euplectes progne*. There are a few records of Burchell's Courser *Cursorius rufus*, now rare in Botswana. A wide range of species restricted to the Kalahari–Highveld biome occur, including Sociable Weaver *Philetairus socius* which breeds, other than in the Kalahari in south-west Botswana, only in an isolated population in the Pitsane grasslands. The Palearctic migrant Olivetree Warbler *Hippolais olivetorum* is not uncommon throughout much of the site (BirdLife International 2017).

The aforementioned IBAs are located within close proximity to the study area, particularly for wide ranging species like vultures. Although the proposed BOSA 400kV power line will not have any direct impact on the IBAs and the species they support in terms displacement through habitat transformation and/or disturbance, species that may engage in nomadic movements (i.e. Kori Bustard and Secretarybird) and vultures that are likely to forage within the study area and in close proximity to the proposed power line, may be susceptible to the collision impact. In a recent publication, Cape Vulture movement patterns and core foraging ranges were found to be closely associated with the spatial distribution of transmission power lines (Figure 3) and that the construction of power lines may contribute to the range expansion of the species to areas that lack suitable perching substrates (Phipps *et al.*, 2013). The vultures' ability to traverse vast distances and the high proportion of time they spend foraging outside protected areas and particularly in the vicinity of power lines makes them especially vulnerable to negative interactions with the expanding power line network across the region. VulPro, a South African NGO dedicated to the conservation of vultures, regularly deploys tracking devices on vultures to ascertain the foraging ranges of the species. Tracking data from five Cape Vultures over the period 2012 to date confirms that they regularly forage and roost in the study area, both in South Africa and Botswana (Figure 4).



**Figure 3.** Stationary GPS locations of satellite tracked Cape Vultures in relation to protected areas and transmission power lines in the northern provinces of South Africa (Phipps *et al*, 2013).



**Figure 4**. Flight activity of five Cape Vultures tracked with satellite devices between 2012 and 2016. Vulture flight activity = orange lines

Proposed BOSA 400kV power line corridor Option C = purple line

2km Buffer = white polygon

# 4.2 Coordinated Waterbird Count (CWAC) Data (South Africa only)

A CWAC site is any body of water, other than the oceans, which supports a significant number (set at approximately 500 individual waterbirds, irrespective of the number of species) of birds which use the site for feeding, and/or breeding and roosting (Harrison *et al.* 2004). This definition includes natural pans, vleis, marshes, lakes, rivers, as well as a range of manmade impoundments (i.e. waste water treatment works). The presence of a CWAC site within the study area is an indication of a large number of bird species occurring there and the overall sensitivity of the area.

There are no CWAC sites within the broader area. The closest sites are Leeupan and Barberspan which are approximately 75km south of the study area. Although these sites constitute one of the largest water fowl sanctuaries in Southern Africa, that can at times support an abundance (c.40,000) and diversity of bird species, the distance between these sites and the study area will result in little to no direct impact on these sites or the species that these areas support.

# 4.3 Description of bird habitat classes

The study area extends over two primary vegetation divisions, namely the Savanna and Grassland biomes in addition to small pockets of Azonal vegetation in the form of Highveld Salt Pans (Mucina & Rutherford 2006). It is generally accepted that vegetation structure, rather than the actual plant species, influences bird species distribution and abundance (Harrison *et al.* 1997). From an avifaunal perspective, the Atlas of southern African Birds (SABAP1) recognises six primary vegetation divisions or biomes within South Africa, namely (1) Fynbos (2) Succulent Karoo (3) Nama Karoo (4) Grassland (5) Savanna and (6) Forest (Harrison *et al.* 1997). These vegetation descriptions do not focus on lists of plant species, but rather on factors which are relevant to bird distribution.

The following bird habitat classes were identified within the study area. Habitat descriptions are based largely on the available vegetation maps as well as, those habitats identified using high resolution Google Earth ©2016 imagery, LiDAR aerial imagery and information collected during the field trip:

# 4.3.1 Woodland/Savanna

# 4.3.1.1 South Africa

The greatest proportion of the study area is situated in the Savanna biome which is characterised by a grassy under-storey and a distinct woody upper-storey of trees and tall shrubs (Harrison *et al.* 1997). Natural woodland occurring in the study area consists of the following vegetation units, namely Dwaalboom Thornveld, Zeerust Thornveld, Dwarsberg-Swartruggens Mountain Bushveld and Madikwe Dolomite Bushveld. Tree Savanna comprises of mixed *Vachellia sp.* and *Combretum apiculatum* woodland in Botswana (Mucina & Rutherford 2006).

The floristic and structural attributes of Dwaalboom Thornveld is fairly homogenous and consists of low to medium high microphyllous bushveld that is dominated by taxa of the genus *Vachellia*. The herbaceous layer is dominated by graminoid taxa as opposed to forb species. The Zeerust Thornveld woodland type is characterised as a deciduous, open to dense short thorny woodland, dominated by *Vachellia* species with herbaceous layer of mainly grasses on deep, high base-status and some clay soils on plains and lowlands.

The Dwarsberg-Swartruggens Mountain Bushveld is comprised of a highly variable vegetation structure that is differentiated by diverse tree and shrub layers. Similarly, this vegetation unit is also dominated by *Vachellia* species. In some places, the woody layer may occur as bush clumps and the grass layer is generally very dense with a great variety of grass species. Madikwe Dolomite Bushveld has tree and shrub layers that are often not clearly distinct, especially on steeper slopes. They are dominated by deciduous trees, particularly *Combretum apiculatum* and *Kirkia wilmsii* with a continuous herbaceous layer, dominated by grasses. These vegetation units are not considered threatened, with only small percentages having been transformed by cultivation, urbanisation, spread of alien species and bush encroachment due to overgrazing by cattle.

Woodland supports a large variety of bird species (it is the most species-rich community in southern Africa) but very few bird species are restricted to this biome. Woodland is particularly rich in raptors, and forms the stronghold for Red List species (recorded in the greater area) such as Bateleur, Martial Eagle, Tawny Eagle, Lanner Flacon, Red-footed Falcon Falco vespertinus, Lappet-faced Vulture and African White-backed Vulture Gyps africanus. It also supports several non-Red List raptor species, such as the Booted Eagle Aquila pennatus, Wahlberg's Eagle Aquila wahlbergi, Lesser Spotted Eagle Aquila pomarina, Steppe Eagle Aquila nipalensis, Brown Snake-Eagle, African Fish-Eagle Haliaeetus vocifer, Black-chested Snake-Eagle and a multitude of medium-sized raptors, for example the migratory Steppe Buzzard Buteo vulpinus, Lizzard Buzzard Kaupifalco monogrammicus, Jackal Buzzard Buteo rufofuscus, African Harrier Hawk (Gymnogene) Polyboroides typus, Gabar Goshawk Melierax gabar, Shikra Accipiter badius, African Hawk-Eagle Aquila spilogaster, European Honey-Buzzard Pernis apivorus, Lesser Kestrel, Greater Kestrel Falco rupicoloides, Rock Kestrel Falco rupicolus and Pearl-spotted Owlet Glaucidium perlatum. Apart from raptors, open woodland and savanna areas are suitable for a wide range of other power line sensitive Red List species, i.e. Kori Bustard, Southern Ground Hornbill Bucorvus leadbeateri, Whitebellied Korhaan, Short-clawed Lark, European Roller Coracias garrulus, Secretarybird and Abdim's Stork Ciconia abdimii.

# 4.3.1.3 Botswana

The entire study area in Botswana is located in the Savanna biome. The woodland consists of Tree Savanna comprised of mixed *Vachellia sp.* and *Combretum apiculatum* woodland. The same complement of species which could potentially occur in woodland on the South African portion of the study area could also be encountered in woodland in the Botswana portion of the study area.

## 4.3.2 Grassland

# 4.3.2.1 South Africa

A smaller proportion of the study area is situated in the Grassland biome and consists predominantly of the Carltonville Dolomite Grassland and Klerksdorp Thornveld vegetation types (Mucina & Rutherford 2006). The Carltonville Dolomite Grassland is a species-rich mosaic of plant community types occurring on undulating plains dissected by hard and compact sedimentary rock ridges. It is characterized by the presence of the following species, *Aristida congesta, Brachiaria serrata, Cynodon dactylon, Digitaria tricholaenoides, Diheteropogon amplectens, Eragrostis chloromelas, Eragrostis racemosa, Heteropogon contortus, Loudetia simplex, Schizachyrium sanguineum, Setaria sphacelata, Themeda triandra,* and a wide variety of herbaceous forbs and other grasses. Klerksdorp Thornveld occurs in two regions, the first in the Wolmaransstad, Ottosdal and Hartebeestfontein region and the other from the Botsolano Game Park north of Mafikeng to the vicinity of Madibogo in the south. Mucina & Rutherford describe the vegetation type as consisting of plains or slightly

undulating plains with open to dense *Vachellia karoo* bush clumps in dry grassland. Fairly significant proportions of these vegetation types have been transformed, mostly by cultivation and urbanisation.

Grasslands represent a significant foraging area for many bird species. Specifically, open grassland in the greater area typically attract the Red List, Lanner Falcon, Red-footed Falcon, White-bellied Korhaan, Blackwinged Pratincole *Glareola nordmanni*, European Roller, Yellow-throated Sandgrouse, Secretarybird and Abdim's Stork, the majority of which are power line sensitive species. The grassland patches are also a favourite foraging area for game birds such as francolins and Helmeted Guineafowl *Numida meleagris*. This in turn attracts large raptors e.g. Martial Eagle, because of both the presence and accessibility of prey.

#### 4.3.2.2 Botswana

The Grassland biome does not extend into the Botswana portion of the study area.

#### 4.3.3 Rivers

# 4.3.3.1 South Africa

The main river system in the South African portion of the broader area is the Marico River, with several tributaries including the Brakfonteinspruit, Kgolane, Pitsedisulejang, Tholwane, Springboklaagte, Lethlakane, Klein-Marico and many associated unnamed ephemeral drainage lines. The proposed alignment does not actually cross any of these rivers, but it does cross some ephemeral drainage lines. Rivers and drainage lines are important habitat for birds in that they act as corridors of microhabitat for waterbirds, while the riparian vegetation on the banks provide potential cover for skulking non-Red List species such as Black Crake Amaurornis flavirostris, Dwarf Bittern Ixobrychus sturmii and Green-backed Heron Butorides striata. Ephemeral rivers and drainage lines generally only flow for short periods in the rainy season, but pools of water can persist for many months and aquatic organisms that are trapped in those pools could provide potential sources of food for various species. Relevant to this study and the rivers, drainage lines and surrounding riparian habitat could attract Red List species such as Black Stork, Yellow-billed Stork Mycteria ibis, Marabou Stork Leptoptilos crumeniferus, Half-collared Kingfisher Alcedo semitorquata, as well as many other non-Red List waterbirds including Reed Cormorant Phalacrocorax africanus, White-breasted Cormorant Phalacrocorax crbo, African Darter Anhinga rufa, African Black Duck Anas sparsa, Comb Duck Sarkidiornis melanotos, White-faced Duck Dendrocygna viduata, African Fish-Eagle Haliaeetus vocifer, Egyptian Goose Alopochen aegyptiacus, Spur-winged Goose Plectropterus gambensis, several heron, egret, ibis and stork species, African Openbill Anastomus lamelligerus, Osprey Pandion haliaetus, and African Spoonbill Platalea alba.

## 4.3.3.2 Botswana

The main river system in the Botswana portion of the study area is the Ngotwane River, with tributaries Dikolakolane, Metsemothlaba, Taung and several unnamed associated ephemeral drainage lines. The characteristics of these rivers, and the avifauna associated with them, are similar to those in the South African portion of the study area. The proposed alignment crosses the Ngotwane River near Isang.

## 4.3.4 Wetlands

## 4.3.4.1 South Africa

Wetlands are characterized by slow flowing seasonal water (or permanently wet) and tall emergent vegetation (rooted or floating) and provide habitat for many water birds. The precarious conservation status of many of the bird species that are dependent on wetlands reflects the critical status of wetlands worldwide, with many having already been destroyed. There are several localized wetlands occurring in the broader area, especially in the southern grassland section which are likely to represent attractive roosting and foraging areas for certain species year-round – not only after rainfall. Of the collision-sensitive Red List species found within the broader area, Pallid Harrier *Circus macrourus*, Greater Painted-snipe *Rostratula benghalensis*, Yellow-billed Stork and Marabou Stork could potentially use these wetlands.

#### 4.3.4.2 Botswana

The broader area in Botswana is quite arid, but there are small seasonal wetlands and pans present, as well as wetland areas associated with the ephemeral rivers and sewage works. Species that could be attracted to these wetland areas are listed in the previous paragraph.

#### 4.3.5 Dams

## 4.3.5.1 South Africa

Many thousands of earthen and other dams exist in the southern African landscape. The South African portion of the broader area contains many dams, including some large ones e.g. the Molatedi Dam, Marico Bosveld Dam and the Kromellenboog Dam. Whilst dams have altered flow patterns of streams and rivers, and affected many bird species detrimentally, a number of species have benefited from their construction. The construction of these dams has probably resulted in a range expansion for many water bird species that were formerly restricted to areas of higher rainfall. Man-made impoundments, although artificial in nature, can be very important for variety of birds, particularly water birds. Apart from the water quality, the structure of the dam, and specifically the margins and the associated shoreline and vegetation, plays a big role in determining the species that will be attracted to the dam. Common species in the study area that could use dams and dam edges (including sewage ponds) include Reed Cormorant, White-breasted Cormorant, African Darter, African Black Duck, Comb Duck, White-backed Duck, White-faced Duck, Egyptian Goose, Spur-winged Goose, several heron, egret, ibis and stork species, African Openbill, Osprey, African Spoonbill and Red-billed Teal Anas erythrorhyncha. Red List species recorded in the study area by SABAP2 that are likely to be attracted to dams include Lesser Flamingo Phoenicopterus minor, Greater Flamingo Phoenicopterus ruber, Pink-backed Pelican, Greater Painted-snipe, Black Stork, Marabou Stork and Yellow-billed Stork. The proposed alignment itself is not situated close to any major dams.

# 4.3.5.2 Botswana

The Botswana portion of the broader area contains a number of important large dams, namely the Bokaa Dam, Gaborone Dam and Ngotwane Dam. The same complement of species could be present at these and other smaller dams and sewage ponds as discussed in the previous paragraph. The proposed alignment itself is not situated close to any major dams.

# 4.3.6 Agricultural clearings and old lands

# 4.3.6.1 South Africa

The tilling of soil is one of the most drastic and irrevocable transformations brought on the environment. It completely destroys the structure and species composition of the natural vegetation, either temporarily or permanently. However, arable or cultivated land may represent a significant feeding area for many bird species in any landscape for the following reasons: through opening up the soil surface, land preparation makes many insects, seeds, bulbs and other food sources suddenly accessible to birds and other predators; the crop or pasture plants cultivated are often eaten themselves by birds, or attract insects which are in turn eaten by birds; during the dry season arable lands often represent the only green or attractive food sources in an otherwise dry landscape. The South African portion of the study area contains extensive agricultural clearings mostly in the form commercial dryland cultivation, irrigated pivots and dryland subsistence cultivation that features prominently in those areas surrounding towns and settlements.

In general, agricultural areas are of lesser importance for the majority of Red List species recorded in the study area, compared to the natural habitats (i.e. woodland, rivers and wetlands). The Red List species recorded in the study area that are most likely to utilise agricultural lands and clearings in the study area are Pallid Harrier, Black-winged Pratincole, Abdim's Stork and Red-footed Falcon. The clearings, including those areas of abandoned old lands could also be utilised by Kori Bustard, Lanner Falcon and Secretarybird and other large, non-Red List power line sensitive species such as White Stork *Ciconia ciconia* and Spur-winged Goose may also use freshly ploughed fields / areas? in the study area to feed.

## 4.3.6.2 Botswana

Dryland subsistence cultivation is dominant form of agricultural activity in the Botswana portion of the study area. The agricultural activity is largely centred around villages and towns. The same complement of species is likely to be found in this habitat as discussed in the previous paragraph.

## 4.3.7 Mountains

# 4.3.7.1 South Africa

Topographically, the majority of the study area is flat. However, mountainous areas and examples of ridges and rocky outcrops are found within the study area and are potentially suitable roosting and breeding habitat for the Red List Lanner Falcon, Verreaux's Eagle and non-Red List Peregrine Falcon *Falco peregrinus* and Rock Kestrel.

# 4.3.7.2 Botswana

There are no mountains or rocky outcrops in the Botswana portion of the study area, except for one rocky outcrop.

#### 4.3.8 Exotic/Alien Trees

# 4.3.8.1 South Africa

Although stands of *Eucalyptus* are strictly speaking alien invader species, they have become important refuges for certain species of raptors, including Martial Eagle and Verreaux's Eagle (pers.obs. Chris van Rooyen). Amur Falcon *Falco amurensis*, a non-Red List Palearctic migrant, will commonly roost in small stands of

Eucalyptus, in addition, other non-Red List species e.g. Black Sparrowhawk Accipiter melanoleucus, Ovambo Sparrowhawk Accipiter ovampensis, Little Sparrowhawk Accipiter minullus and African Cuckoo Hawk Aviceda cuculoides that may also utilise these trees for roosting and breeding purposes. Stands of alien trees are found all over the broader area.

#### 4.3.8.2 Botswana

There are also stands of alien trees found within the broader area in Botswana, although to a lesser extent than in South Africa.

#### 4.3.9 Towns and Settlements

#### 4.3.9.1 South Africa

The broader area in South Africa contains many villages and towns. These areas include surface infrastructure such as roads and buildings. Built-up areas generally are of little value to sensitive Red List bird species due to their degraded nature and the associated disturbance factor. They do however play an important role in providing safe refuge and foraging opportunities for small passerine species that have become common in urban environments. The Red List Lanner Falcon could be attracted to poultry in the settlements.

## 4.3.9.2 Botswana

The broader area in Botswana contains numerous villages. As is the case across the border in South Africa, built-up areas generally are of little value to sensitive Red List bird species due to their degraded nature and the associated disturbance factor.

## 4.3.10 General

SABAP2 reporting rates for the majority of the abovementioned Red List avifauna potentially occurring in the nine habitat classes discussed above are relatively low (see Table 4-1), indicating that human activity has impacted on the avifauna and that levels of habitat transformation and disturbance are high. Table 4-1 details the micro habitats that each Red List bird species typically frequents in the broader study area – see Appendix 1 for a photographic record of the different habitat classes in the study area.

# 4.4 Power line sensitive species potentially occurring in the study area

A combined total of at least 404 bird species have been recorded by SABAP2 within the relevant pentads within the combined broader area of South Africa and Botswana (see Appendix 2). The presence of these species in the combined broader area provides an indication of the diversity of species that could potentially occur along the proposed power line route. A total of 97 power line sensitive species have been recorded in the combined broader area during the SABAP2 atlassing period to date. Thirty of these are considered to be of conservation concern according to the 2015 Eskom Red Data Book of Birds of South Africa, Lesotho and Swaziland (Taylor *et al*, 2015) and the IUCN Red List (2016). For each of these threatened species, the potential for occurring in a specific habitat class is indicated in Table 4.1, in addition to the type of impact that could potentially affect each species as a result of the construction and operation of the BOSA 400kV power line and its associated substations.

Twenty-three globally threatened bird species occur in Botswana, 15 of which have been recorded within the broader area during the SABAP1 and SABAP2 atlassing periods. Although there has been an increase in the number of globally threatened birds in Botswana since 2000, generally the status of birds throughout the country is relatively good (Kootsositse et al. in press). This increase in species of conservation concern can be attributed to these species being listed as globally threatened, following declines elsewhere in the world and not necessarily a deterioration of the status of birds in Botswana (Hancock, 2008). The Egyptian Vulture, Basra Reed Warbler, Black Harrier, Blue Crane and Denham's Bustard are all in the IUCN Red List, but have not been listed by BirdLife Botswana as species of conservation concern (Botswana Government, 2009). However, some species like the Wattled Crane, Short-clawed Lark (>90% of its global population in Southeastern Botswana) and Slaty Egret (85% of its global population in the Okavango Delta) have their core populations in Botswana. They, therefore, require special consideration to ensure that their populations remain stable and secure. It has been found that densities for most species, such as large raptors, are considerably higher in protected areas than in unprotected areas (Herremans, 1998; Herremans-Tonnoeyr, 2000). Most species are highly sensitive to human disturbance, particularly when nesting. Other species like game birds and bustards are susceptible to hunting and snaring for food and, are therefore good indicators of human pressure on birds as food resources.

Although this assessment focuses on the impacts on regionally and globally threatened species, as these are the species of highest conservation concern, the impact on the more common species has also been considered, although not on an individual species basis. It is worth noting that since the impacts are usually the same across various species, threatened species can generally be used as surrogate species for the others in terms of impacts and the necessary mitigation.

Table 4-1: Red List species that could potentially occur in the study area

Name	Regional status SA (2015)	Regional	Global status (IUCN, 2016)	SABAP2 Av. reporting rate (%)	Savanna/ Woodland	Rivers, Wetlands & Dams	Grassland (SA only)	Agricultural Lands	Mountains/ Ridges	Exotic tree stands (Eucalyptus)	Collisions	Displacement through disturbance	Displacement through habitat destruction
Bateleur Terathopius ecaudatus	EN	вос	NT	0.55	х	-	-	-	-	-	х	х	х
Bustard, Kori <i>Ardeotis kori</i>	NT	Threatened or declining	NT	8.55	Open savanna	-	-	Old agric. lands	-	-	x	х	-
Duck, Maccoa Oxyura maccoa	NT	-	NT	1.10	-	х	-	-	-	-	х	х	-
Eagle, Martial Polemaetus bellicosus	EN	вос	VU	2.34	х	-	-	-	-	х	x	x	x
Eagle, Tawny <i>Aquila rapax</i>	EN	-	LC	2.76	х	-	-	-	-	-	х	х	х
Eagle, Verreaux's Aquila verreauxii	VU	-	LC	1.93	х	-	-	-	х	х	х	х	х
Falcon, Lanner Falco biarmicus	VU	-	LC	8.14	х	-	х	Old agric. lands	х	-	х	-	-
Falcon, Red-footed Falco vespertinus	NT	-	NT	0.28	Open woodland	ı	х	х	-	х	х	-	•
Flamingo, Lesser Phoenicopterus minor	NT	NT	NT	0.41	-	х	-	-	-	-	X	-	1
Flamingo, Greater Phoenicopterus ruber	NT	Threatened or declining		1.66	-	х	-	-	-	-	x	-	-
Ground Hornbill, Southern Bucorvus leadbeateri	EN	Threatened or declining	VU	0.14	х	-	-	-	-	-	х	х	х
Harrier, Pallid Circus macrourus	NT	-	NT	0.41	-	x (wetlands)	x	x	-	-	x	х	х
Kingfisher, Half-collared Alcedo semitorquata	NT	-	LC	0.14	-	х	-	-	-	-	-	х	-
Korhaan, White-bellied Eupodotis senegalensis	VU	-	LC	0.14	Open savanna	-	х	-	-	-	х	х	-
Lark, Short-clawed Certhilauda chuana	NT	BOC	LC	6.07	Open savanna	-	-	-	-	-	-	х	-
Painted-snipe, Greater Rostratula benghalensis	VU	-	LC	0.28	-	х	-	-	-	-	-	-	-

EN = Endangered, VU = Vulnerable, NT = Near threatened, LC = Least concern, BOC = Bird of concern

# Final Bird Impact Assessment Study: Botswana-South Africa (BOSA) Transmission Interconnection Project

Name	Regional status SA (2015)	Regional status Botswana (2000)	Conservation status (IUCN, 2016)	SABAP2 Av. reporting rate (%)	Savanna/ Woodland	Rivers, Wetlands & Dams	Grassland (SA only)	Agricultural Lands	Ridges	Exotic tree stands (Eucalyptus)	Collisions	Displacement through disturbance	Displacement through habitat destruction
Pelican, Pink-backed Pelecanus rufescens	VU	вос	LC	0.14	-	х	-	-	-	-	x	-	-
Pratincole, Black-winged Glareola nordmanni	NT	-	NT	0.69	-	-	х	х	-	-	-	х	-
Roller, European Coracias garrulus	NT	-	NT	7.03	Open woodland	-	х	-	-	-	-	-	-
Sandgrouse, Yellow-throated Pterocles gutturalis	NT	-	LC	11.17	-	-	х	х	-	-	х	-	-
Secretarybird Sagittarius serpentarius	VU	-	VU	4.69	Open woodland	-	-	Old agric. lands	-	-	х	х	-
Stork, Abdim's Ciconia abdimii	NT	-	LC	1.79	Open woodland	x (pans)	х	х	-	-	х	-	-
Stork, Black Ciconia nigra	VU	-	LC	1.24	-	х	-	-	х	-	х	х	х
Stork, Marabou Leptoptilos crumeniferus	NT	-	LC	4.28	х	х	-	-	-	-	х	х	-
Stork, Yellow-billed Mycteria ibis	EN	-	LC	1.10	-	х	-	-	-	-	х	х	-
Vulture, Cape Gyps coprotheres	EN	EN	VU	5.52	Open woodland	-	x (foraging)	-	-	-	х	х	-
Vulture, Lappet-faced Torgos tracheliotus	EN	BOC	EN	6.48	х	-	x (foraging)	-	-	-	х	х	х
Vulture, White-backed Gyps africanus	EN	-	EN	12.14	х	-	x (foraging)	-	-	-	х	х	х

EN = Endangered, VU = Vulnerable, NT = Near threatened, LC = Least concern, BOC = Bird of concern

# 5 DESCRIPTION OF EXPECTED IMPACTS

Because of their size and prominence, electrical infrastructure constitutes an important interface between wildlife and man. Negative interactions between wildlife and electricity structures take many forms, but two common problems in southern Africa are electrocution of birds (and other animals) and birds colliding with power lines. (Ledger and Annegarn 1981; Ledger 1983; Ledger 1984; Hobbs and Ledger 1986a; Hobbs and Ledger 1986b; Ledger, Hobbs and Smith, 1992; Verdoorn 1996; Kruger and Van Rooyen 1998; Van Rooyen 1999; Van Rooyen 1999; Van Rooyen 2000; Anderson 2001; Shaw 2013).

#### 5.1 Electrocutions

Electrocution refers to the scenario where a bird is perched or attempts to perch on the electrical structure and causes an electrical short circuit by physically bridging the air gap between live components and/or live and earthed components (van Rooyen 2004). Electrocution risk is strongly influenced by the power line voltage of the and design of the pole structure and mainly affects larger, perching species, such as vultures, eagles and storks, easily capable of spanning the spaces between energized components.

## 5.1.1 South Africa

Due to the large size of the clearances on most overhead lines of above 132kV, electrocutions are generally ruled out as even the largest birds cannot physically bridge the gap between dangerous components. It can be concluded that electrocutions on the proposed BOSA 400kV power line will not be possible through conventional mechanisms. Electrocutions within the proposed Watershed B substation are possible, but should not affect the more sensitive Red List bird species as these species are unlikely to use the infrastructure within the substation yards for perching or roosting.

# 5.1.2 Botswana

The discussion in 5.1.1 above is also applicable to the section of the proposed powerline in Botswana, and the existing Isang substation.

## 5.2 Collisions

Collisions are probably the biggest single threat posed by power lines to birds in southern Africa (van Rooyen 2004; Shaw 2013). Most heavily impacted upon are bustards, storks, cranes and various species of waterbirds. These species are mostly heavy-bodied birds with limited manoeuvrability, which makes it difficult for them to take the necessary evasive action to avoid colliding with power lines (van Rooyen 2004; Anderson 2001; Shaw 2013).

In a recent PhD study, Shaw (2013) provides a concise summary of the phenomenon of avian collisions with power lines:

"The collision risk posed by power lines is complex and problems are often localised. While any bird flying near a power line is at risk of collision, this risk varies greatly between different groups of birds, and depends on the interplay of a wide range of factors (APLIC 1994). Bevanger (1994) described these factors in four main groups – biological, topographical, meteorological and technical. Birds at highest risk are those that are both susceptible to collisions and frequently exposed to power lines, with waterbirds, gamebirds, rails, cranes and

bustards usually the most numerous reported victims (Bevanger 1998, Rubolini et al. 2005, Jenkins et al. 2010).

The proliferation of man-made structures in the landscape is relatively recent, and birds are not evolved to avoid them. Body size and morphology are key predictive factors of collision risk, with large-bodied birds with high wing loadings (the ratio of body weight to wing area) most at risk (Bevanger 1998, Janss 2000). These birds must fly fast to remain airborne, and do not have sufficient manoeuvrability to avoid unexpected obstacles. Vision is another key biological factor, with many collision-prone birds principally using lateral vision to navigate in flight, when it is the low-resolution and often restricted, forward vision that is useful to detect obstacles (Martin & Shaw 2010, Martin 2011, Martin et al. 2012). Behaviour is important, with birds flying in flocks, at low levels and in crepuscular or nocturnal conditions at higher risk of collision (Bevanger 1994). Experience affects risk, with migratory and nomadic species that spend much of their time in unfamiliar locations also expected to collide more often (Anderson 1978, Anderson 2002). Juvenile birds have often been reported as being more collision-prone than adults (e.g. Brown et al. 1987, Henderson et al. 1996).

Topography and weather conditions affect how birds use the landscape. Power lines in sensitive bird areas (e.g. those that separate feeding and roosting areas, or cross flyways) can be very dangerous (APLIC 1994, Bevanger 1994). Lines crossing the prevailing wind conditions can pose a problem for large birds that use the wind to aid take-off and landing (Bevanger 1994). Inclement weather can disorient birds and reduce their flight altitude, and strong winds can result in birds colliding with power lines that they can see but do not have enough flight control to avoid (Brown et al. 1987, APLIC 1994).

The technical aspects of power line design and siting also play a big part in collision risk. Grouping similar power lines on a common servitude, or locating them along other features such as tree lines, are both approaches thought to reduce risk (Bevanger 1994). In general, low lines with short span lengths (i.e. the distance between two adjacent pylons) and flat conductor configurations are thought to be the least dangerous (Bevanger 1994, Jenkins et al. 2010). On many higher voltage lines, there is a thin earth (or ground) wire above the conductors, protecting the system from lightning strikes. Earth wires are widely accepted to cause the majority of collisions on power lines with this configuration because they are difficult to see, and birds flaring to avoid hitting the conductors often put themselves directly in the path of these wires (Brown et al. 1987, Feanes 1987, Bevanger 1994)."

As mentioned by Shaw (2013) in the extract above, several factors are thought to influence avian collisions, including the manoeuvrability of the bird, topography, weather conditions and power line configuration. An important additional factor that previously has received little attention is the visual capacity of birds; i.e. whether they are able to see obstacles such as power lines, and whether they are looking ahead to see obstacles with enough time to avoid a collision. In addition to helping explain the susceptibility of some species to collision, this factor is essential to planning effective mitigation measures. Recent research provides the first evidence that birds can render themselves blind in the direction of travel during flight through voluntary head movements (Martin & Shaw 2010). Visual fields were determined in three bird species representative of families known to be subject to high levels of mortality associated with power lines i.e. Kori Bustards, Blue Cranes and White Storks. In all species the frontal visual fields showed narrow and vertically long binocular fields typical of birds that take food items directly in the bill under visual guidance. However, these species differed markedly in the vertical extent of their binocular fields and in the extent of the blind areas which project above and below the binocular fields in the forward facing hemisphere. The importance of these blind areas is that when in flight, head movements in the vertical plane (pitching the head to look downwards) will render the bird blind in the

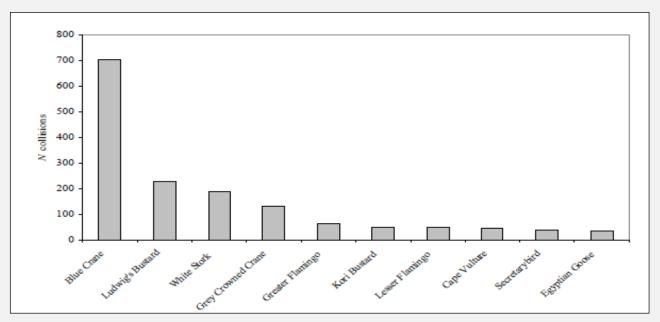
direction of travel. Such movements may frequently occur when birds are scanning below them (for foraging or roost sites, or for conspecifics). In bustards and cranes pitch movements of only 25° and 35° respectively are sufficient to render the birds blind in the direction of travel; in storks head movements of 55° are necessary. That flying birds can render themselves blind in the direction of travel has not been previously recognised and has important implications for the effective mitigation of collisions with human artefacts including wind turbines and power lines. These findings have applicability to species outside of these families especially raptors (*Accipitridae*) which are known to have small binocular fields and large blind areas similar to those of bustards and cranes, and are also known to be vulnerable to power line collisions.

Thus, visual field topographies which have evolved primarily to meet visual challenges associated with foraging may render certain bird species particularly vulnerable to collisions with human artefacts, such as power lines and wind turbines that extend into the otherwise open airspace above their preferred habitats. For these species placing devices upon power lines to render them more visible may have limited success since no matter what the device the birds may not see them. It may be that in certain situations it may be necessary to distract birds away from the obstacles, or encourage them to land nearby (for example by the use of decoy models of conspecifics, or the provision of sites attractive for roosting) since increased marking of the obstacle cannot be guaranteed to render it visible if the visual field configuration prevents it being detected. Perhaps most importantly, the results indicate that collision mitigation may need to vary substantially for different collision prone species, taking account of species specific behaviours, habitat and foraging preferences, since an effective all-purpose marking device is probably not realistic if some birds do not see the obstacle at all (Martin & Shaw 2010).

Despite speculation that line marking might be ineffective for some species due to differences in visual fields and behaviour, or have only a small reduction in mortality in certain situations for certain species, particularly bustards (Martin & Shaw 2010; Barrientos et al. 2012; Shaw 2013), it is generally accepted that marking a line with PVC spiral type Bird Flight Diverters (BFDs) can reduce the collision mortality rates (Sporer et al. 2013; Barrientos et al. 2012, Alonso & Alonso 1999; Koops & De Jong 1982). Regardless of statistical significance, a slight mortality reduction may be very biologically relevant in areas, species or populations of high conservation concern (e.g. Ludwig's Bustard) (Barrientos et al. 2012). Beaulaurier (1981) summarised the results of 17 studies that involved the marking of earth wires and found an average reduction in mortality of 45%. A recent study reviewed the results of 15 wire marking experiments in which transmission or distribution wires were marked to examine the effectiveness of flight diverters in reducing bird mortality. The presence of flight diverters was associated with a decrease in bird collisions. At unmarked lines, there were 0.21 deaths/1000 birds (n = 339,830) that flew among lines or over lines. At marked lines, the mortality rate was 78% lower (n = 1,060,746) (Barrientos et al. 2011). Koops and De Jong (1982) found that the spacing of the BFDs was critical in reducing the mortality rates - mortality rates are reduced up to 86% with a spacing of 5 metres, whereas using the same devices at 10 metre intervals only reduces the mortality by 57%. Line markers should be as large as possible, and highly contrasting with the background. Colour is probably less important, as during the day the background will be brighter than the obstacle with the reverse true at lower light levels (e.g. at twilight, or during overcast conditions). Black and white interspersed patterns are likely to maximise the probability of detection (Martin et al. 2010).

A potential impact of the proposed power lines is collisions with the earth wire present on the proposed power line. Quantifying this impact in terms of the likely number of birds that will be impacted, is very difficult because such a huge number of variables play a role in determining the risk, for example weather, rainfall, wind, age, flocking behaviour, power line height, light conditions, topography, population density and so forth. However,

from incidental record keeping by the Endangered Wildlife Trust: Wildlife & Energy Programme (South African NGO) it is possible to give a measure of what species are likely to be impacted upon (Figure 5 - Jenkins *et al.* 2010). This only gives a measure of the general susceptibility of the species to power line collisions, and not an absolute measurement for any specific line.



**Figure 5:** The top ten collision prone bird species in South Africa, in terms of reported incidents contained in the Eskom/EWT Strategic Partnership central incident register 1996 - 2008 (Jenkins *et al.* 2010)

#### 5.2.1 South Africa

Relevant to this development, collisions are likely to be linked to specific habitat types and/or specific sets of circumstances. The following potential collision scenarios, involving Red List species, present themselves in the study area (see also Table 4-1):

- Lines crossing rivers. These are important habitat for a variety of Red List species, and the constant movement of birds up and down the river in search of food creates a collision risk.
- Proximity of breeding Red List raptors and vultures to the proposed power lines. In this scenario, the young, recently fledged birds would be most at risk of collisions in the woodland biome.
- Lines crossing or skirting areas of natural grassland or old and fallow lands in commercial farming areas.
- Lines crossing agricultural fields surrounded by natural woodland are important for other large terrestrial species, which are highly susceptible to the collision impact.
- Vultures feeding on a carcass in close proximity to the proposed lines. Vultures descending to a carcass
  are at risk of collisions with a nearby power line. Birds will also be at risk when rapidly taking off at the
  carcass if disturbed by people or mammalian predators.
- Vultures have taken to roosting and perching (sometimes overnight) on existing 400kV transmission infrastructure (Figure 4 Phipps et al. 2013). Camera trap footage of two 400kV power lines located at the Rhino & Lion Park in the Cradle of Humankind, revealed that the vultures roost on the earth peaks and are flying extremely close to the earth wires when landing and taking off from the earth peaks (Smallie & Strugnell, 2011). It is highly likely that the vultures in the study area are behaving in a similar manner, resulting in them being vulnerable to collisions with the proposed BOSA 400kV overhead earth wires.

#### 5.2.2 Botswana

Relevant to this development, collisions are likely to be linked to specific habitat types and/or specific sets of circumstances. The following potential collision scenarios, involving Red List species, present themselves in the study area (see also Table 4.1):

- Lines crossing rivers. These are important habitat for a variety of Red List species, and the constant movement of birds up and down the river in search of food creates a collision risk.
- Proximity of breeding Red List raptors and vultures to the proposed power lines. In this scenario, the young,
   recently fledged birds would be most at risk of collisions in the woodland biome.
- Lines crossing agricultural fields surrounded by natural woodland are important for other large terrestrial species, which are highly susceptible to the collision impact.
- Vultures feeding on a carcass in close proximity to the proposed lines. Vultures descending to a carcass
  are at risk of collisions with a nearby power line. Birds will also be at risk when rapidly taking off at the
  carcass if disturbed by people or mammalian predators.
- Vultures have taken to roosting and perching (sometimes overnight) on existing 400kV transmission infrastructure (pers. obs). Camera trap footage of two 400kV power lines located at the Rhino & Lion Park in the Cradle of Humankind in South Africa, revealed that the vultures roost on the earth peaks and are flying extremely close to the earth wires when landing and taking off from the earth peaks (Smallie & Strugnell, 2011). It is highly likely that the vultures in the study area are behaving in a similar manner, resulting in them being vulnerable to collisions with the proposed BOSA 400kV overhead earth wires.

# 5.3 Displacement due to habitat transformation and disturbance

During the construction phase and maintenance of power lines and substations, some habitat destruction and transformation inevitably takes place. This happens with the construction of access roads, the clearing of servitudes and the levelling of substation yards. Servitudes have to be cleared of excess vegetation at regular intervals in order to allow access to the line for maintenance, to prevent vegetation from intruding into the legally prescribed clearance gap between the ground and the conductors and to minimize the risk of fire under the line, which can result in electrical flashovers. These activities have an impact on birds breeding, foraging and roosting in or in close proximity of the servitude through transformation of habitat, which could result in temporary or permanent displacement.

# 5.3.1 South Africa

In the present instance, the risk of displacement of Red List species due to habitat transformation is likely to be fairly limited given the low reporting rate for Red List species in the broader area. The biggest potential impact would be the removal of large trees that could potentially serve as nesting substrate for large Red List raptors such as those listed in Table 4.1 (and many other non-threatened avifauna), although again it is noted that reporting rates for these species are very low.

Historically (i.e. before the establishment of the current settlements and industries) the area surrounding the proposed power lines comprised entirely of undisturbed woodland. As a result, it almost certainly supported a number of power line sensitive species, particularly Red List raptor species such as Martial Eagle, Tawny

Eagle, Bateleur, Lappet-faced Vulture and also non-raptors such as Southern Ground Hornbill and Kori Bustard. However, the area has been transformed to accommodate a change in land use (i.e. urban settlement and agriculture) which reduced the number and variety of species originally inhabiting the area, on account of the loss of habitat and decline in food availability. However intact (if disturbed) areas of woodland habitat still remain in the study area, it is therefore likely that the remaining Red List species will still utilize the area, albeit only irregularly for some species. Vultures are regularly present (Figure 4), not so much because of the remaining woodland, but because of the high numbers of livestock and existing high voltage structures which provide convenient perches and roosts. The clearing of woodland (mostly small trees and woody shrub) under the new line should have a limited impact on the avifauna, provided that large trees are not removed. The biggest impact is likely to be where riparian vegetation needs to be cleared, particularly large trees, as these trees are important breeding and roosting substrate, especially for raptors.

The habitat at the three proposed Watershed B substation alternatives, namely disturbed open woodland on old agricultural clearings, does not contain unique features that will make it critically important for avifauna, particularly the Red List species mentioned in the previous paragraphs. This habitat is common in the area and due to the mobility of the large raptor species; they could conceivably forage in similar habitat adjacent to the substation. The species that are most likely to be affected by the loss of habitat are the smaller, non-threatened passerines that are currently potentially resident in the area to be taken up by the proposed substation. It is not envisaged that any Red List species will be displaced from the broader area by the habitat transformation that will take place as a result of the construction of the proposed Watershed B substation.

Apart from direct habitat destruction, the abovementioned construction and maintenance activities also impact on birds through disturbance; this could lead to breeding failure if the disturbance happens during a critical part of the breeding cycle. Construction activities in close proximity could be a source of disturbance and could lead to temporary breeding failure or even permanent abandonment of nests. The relatively low reporting rates for Red List species in the study area are an indication that they are not regularly utilising the area for breeding. However, if the alignment is authorised, a detailed inspection would be required to establish if there are any breeding Red List species that could be disturbed. In such an event, appropriate mitigation measures would need to be implemented (such as postponing the construction of the line to avoid peak breeding season).

Relevant to this study, the type of impact that could potentially affect each of the Red List species, recorded in the study area, as a result of the construction and operation of the BOSA 400kV power line and its associated substations are indicated in Table 4.1.

## 5.3.2 Botswana

The discussion in 5.3.1 above is also applicable to the section of the proposed powerline in Botswana.

# 6 ASSESSMENT OF POTENTIAL IMPACTS

The methodology for assessing the potential impacts of the proposed BOSA TX 400kV line is attached as Appendix 3. The impact assessment tables below provide a summary of the assessment process for each impact. The sections of line falling in South Africa and Botswana are assessed separately.

# 6.1 South Africa

# 6.1.1 Assessment of direct impacts

**Table 6-1: Electrocution** 

IMPACT DESCRIPTION: Electrocution of Red List species in the Watershed B Substation										
Predicted for project phase:	Pre- construction	Construction	Decommissioning							
PRE-MITIGATION										
Dimension Rating Motivation										
Duration	Long-term		0							
Extent	Local		Consequence: Negligible	Significance:						
Intensity	Negligible		regugible	Very low						
Probability	Very unlikely									
MITIGATION:										
With regards to electrocution a mitigation be a	to the infrastructure at this stage. It is rat applied reactively. T d be electrocuted.	within the substation yard, the hardv her recommended that if on-going ir his is an acceptable approach becau	npacts are recorded o	nce operational, site specific						
With regards to electrocution a mitigation be substation and	to the infrastructure at this stage. It is rat applied reactively. T d be electrocuted.	her recommended that if on-going ir	npacts are recorded o	nce operational, site specific						
With regards a electrocution a mitigation be a substation and	to the infrastructure at this stage. It is rat applied reactively. To be electrocuted.	her recommended that if on-going ir his is an acceptable approach becau	npacts are recorded o	nce operational, site specific						
With regards to electrocution a mitigation be a substation and post-MITIGAD Dimension	to the infrastructure at this stage. It is rat applied reactively. T d be electrocuted.	her recommended that if on-going ir his is an acceptable approach becau	npacts are recorded o use Red List bird spec	nce operational, site specific ies are unlikely to frequent the						
With regards of electrocution a mitigation be a substation and post-MITIGAD Dimension	to the infrastructure at this stage. It is rat applied reactively. To be electrocuted.  ATION  Rating  Long-term	her recommended that if on-going ir his is an acceptable approach becau	npacts are recorded o use Red List bird spec	nce operational, site specific						

## **Table 6-2: Displacement**

IMPACT [	IMPACT DESCRIPTION: Displacement of Red List species due to habitat destruction and disturbance										
Predicted for project phase:	Pre- construction	Construction	Operation	Decommissioning							
PRE-MITIGAT	TION										
Dimension	Rating	Motivation									
Duration	Short-term										
Extent	Site-specific		Consequence: Slightly	O'maifiann an							
Intensity	Moderate - negative		detrimental	Significance: Low - negative							
Probability	Fairly likely										
MITIGATION											

- The primary means of mitigating this impact is through the selection of the optimal route for the lines through this area, explained in Section 1.2 above. This will ensure that sensitive habitats (e.g. riparian vegetation and water bodies) are avoided as far as possible.
- Construction activity should be restricted to the immediate footprint of the infrastructure.
- Access to the remainder of the site should be strictly controlled to prevent unnecessary disturbance of Red List species.
- Measures to control noise should be applied according to current best practice in the industry.
- Maximum use should be made of existing access roads and the construction of new roads should be kept to a minimum.
- The recommendations of the ecological and botanical specialist studies must be strictly implemented, especially as far as limitation of the construction footprint and rehabilitation of disturbed areas is concerned.
- The final powerline alignment must be inspected on foot by the avifaunal specialist prior to construction to ascertain if any Red List species nests are present. All relevant detail must be recorded i.e. species, coordinates and nest status. Should any nests be recorded, it would require management of the potential impacts on the breeding birds once construction commences, which would necessitate the involvement of the avifaunal specialist and the Environmental Control Officer. An effective communication strategy should be implemented whereby the avifaunal specialist is provided with a construction schedule which will enable him/her to ascertain when and where such breeding Red Data species could be impacted by the construction activities. This could then be addressed through the timing of construction activities during critical periods of the breeding cycle, once it has been established that a particular nest is active.

POST-MITIGA	POST-MITIGATION									
Dimension	Rating	Motivation								
Duration	Short-term									
Extent	Site-specific		Consequence: Slightly	O'maiffeanna.						
Intensity	Moderate - negative		detrimental	Significance: Very low						
Probability	Very unlikely									

Table 6-3: Collision

IMPACT DESCRIPTION: Mortality of Red List species due to collsions with the earthwire of the 400kV					
		powerling	е		
Predicted for project phase:  Pre-construction  Construction  Operation  Decommissioning					
PRE-MITIGA	TION				
Dimension	Rating	Motivation			
Duration	Long-term				
Extent	Local		Consequence: Highly detrimental	Significance:	
Intensity	High - negative		Tinging detiminants	Moderate - negative	
Probability	Fairly likely				
MITIGATION.	:				
High risk sections of power line must be identified by a qualified avifaunal specialist during the walk-through phase of the project, once the alignment has been finalized. If power line marking is required, bird flight diverters must be installed on the full span length on each of the conductors (according to Botswana Power Corporation guidelines, or, if the former have not yet been developed, according to the Eskom Guidelines (see Appendix 4). Light and dark colour devices must be alternated so as to provide contrast against both dark and light backgrounds respectively. These devices must be installed as soon as the conductors are strung.  POST-MITIGATION					
Dimension	Rating	Motivation			
Duration	Long-term				
Extent	Local		Consequence: Highly detrimental	Significance:	
Intensity	High - negative		I lightly detrimental	Low - negative	
Probability	Unlikely		•		

### 6.1.2 Assessment of cumulative impacts

### Electrocution

The proposed powerline will not increase the risk of powerline electrocutions for Red List avifauna, therefore the cumulative impact of this potential impact is zero for all practical reasons.

### Displacement due to habitat destruction and disturbance

Although each power line probably affects a relatively small proportion of the landscape, there are already several existing activities, e.g. agriculture, and infrastructure, e.g. powerlines, roads and mining, in the greater area, that has resulted in significant habitat transformation. An additional 400kV powerline will add to these impacts, and will result in additional fragmentation of the habitat. The additional powerline will therefore result in a moderate increase of the cumulative displacement impact of existing anthropogenic activities on Red List avifauna in the area.

### Collision

The cumulative impact of collision mortality on several Red List species in the greater area is likely to be moderate, although the actual figures are not known. It is for example not known how many vultures are killed annually through powerline collisions in the greater area, although the number of flights across and especially roosting on existing powerlines could be significant. Specific concern exists for vultures because, while they are more vulnerable to electrocutions than collisions, they are also vulnerable to collisions, especially in high risk areas such as in close proximity to vulture restaurants or at powerline roosts. The additional powerline will likely result in a moderate increase of the cumulative collision impact of existing powerlines on Red List avifauna in the greater area.

### 6.1.3 No-Go option

Should the proposed 400kV powerline not be constructed, the ecological integrity of the area as it currently exists will be maintained as far as avifauna is concerned. No additional negative impacts on Red List avifauna are foreseen as a result of the development not taking place.

### 6.2 Botswana

### 6.2.1 Assessment of direct impacts

**Table 6-4: Electrocution** 

IMPACT DESCRIPTION: Electrocution of Red List species in the Isang substation				
Pre- construction	Construction	Operation	Decommissioning	
TION				
Rating	Motivation			
Long-term				
Local		Consequence:	Q	
Moderate - negative		detrimental	Significance: Very low	
Very unlikely		•		
	Pre- construction  FION  Rating  Long-term  Local  Moderate -	Preconstruction  Construction  FION  Rating Motivation  Long-term  Local  Moderate -	Pre-construction Construction Operation  FION  Rating Motivation  Long-term  Local Consequence: Moderately detrimental	

With regards to the infrastructure within the substation yard, the hardware is too complex to warrant any mitigation for electrocution at this stage. It is rather recommended that if on-going impacts are recorded once operational, site specific mitigation be applied reactively. This is an acceptable approach because Red List bird species are unlikely to frequent the substation and be electrocuted.

POST-MITIGATION				
Dimension	Rating	Motivation		
Duration	Long-term			
Extent	Site-specific		Consequence:	
Intensity	Moderate - negative		Moderately detrimental	Significance: Very low
Probability	Very unlikely			

### **Table 6-5: Displacement**

far as possible.

IMPACT DESCRIPTION: Displacement of Red List species due to habitat destruction and disturbance					
Predicted for project phase:	Pre- construction	Construction	Operation	Decommissioning	
PRE-MITIGAT	TION				
Dimension	Rating	Motivation			
Duration	Short-term				
Extent	Site-specific		Consequence: Slightly	O'maiffanna an	
Intensity	Moderate - negative		detrimental	Significance: Low - negative	
Probability	Fairly likely				
MITICATION					

- The primary means of mitigating this impact is through the selection of the optimal route for the lines through this area, explained in Section 1.2 above This will ensure that sensitive habitats (e.g. riparian vegetation and water bodies) are avoided as
- Construction activity should be restricted to the immediate footprint of the infrastructure.
- Access to the remainder of the site should be strictly controlled to prevent unnecessary disturbance of Red List species.
- Measures to control noise should be applied according to current best practice in the industry.
- · Maximum use should be made of existing access roads and the construction of new roads should be kept to a minimum.
- The recommendations of the ecological and botanical specialist studies must be strictly implemented, especially as far as limitation of the construction footprint and rehabilitation of disturbed areas is concerned.
- The final powerline alignment must be inspected on foot by the avifaunal specialist prior to construction to ascertain if any Red List species nests are present. All relevant detail must be recorded i.e. species, coordinates and nest status. Should any nests be recorded, it would require management of the potential impacts on the breeding birds once construction commences, which would necessitate the involvement of the avifaunal specialist, BirdLife Botswana and the Environmental Control Officer. An effective communication strategy should be implemented whereby the avifaunal specialist is provided with a construction schedule which will enable him/her to ascertain when and where such breeding Red Data species could be impacted by the construction activities. This could then be addressed through the timing of construction activities during critical periods of the breeding cycle, once it has been established that a particular nest is active.

POST-MITIGATION					
Dimension	Rating	Motivation			
Duration	Short-term		_		
Extent	Site-specific		Consequence: Slightly	O'maifine and a	
Intensity	Moderate - negative		detrimental	Significance: Very low	
Probability	Very unlikely				

### Table 6-6: Collisions

IMPACT DESCRIPTION: Mortality of Red List species due to collsions with the earthwire of the 400kV powerline								
Predicted for project phase:	Pre- construction	Construction	Operation	Decommissioning				
PRE-MITIGAT	TION							
Dimension	Rating	Motivation						
Duration	Long-term		_					
Extent	Local		Consequence: Highly detrimental	Significance:				
Intensity	High - negative		Tiginy dominontal	Moderate - negative				
Probability	Fairly likely							
1 Tobability	, ,			MITIGATION:				

High risk sections of power line must be identified by a qualified avifaunal specialist during the walk-through phase of the project, once the alignment has been finalized. If power line marking is required, bird flight diverters must be installed on the full span length on each of the conductors (according to Botswana Power Corporation guidelines, or, if the former have not yet been developed, according to the Eskom Guidelines (see Appendix 4). Light and dark colour devices must be alternated so as to provide contrast against both dark and light backgrounds respectively. These devices must be installed as soon as the conductors are strung.

POST-MITIGATION				
Dimension	Rating	Motivation		
Duration	Long-term			
Extent	Local		Consequence: Highly detrimental	Significance:
Intensity	High - negative		Trigrily detilinental	Low - negative
Probability	Unlikely			

### 6.2.2 Assessment of cumulative impacts

### Electrocution

The proposed powerline will not increase the risk of powerline electrocutions for Red List avifauna, therefore the cumulative impact of this potential impact is zero for all practical reasons.

### Displacement due to habitat destruction and disturbance

Although each power line probably affects a relatively small proportion of the landscape, there are already several existing activities, e.g. agriculture, and infrastructure, e.g. powerlines, roads and mining, in the greater area, that has resulted in significant habitat transformation. An additional 400kV powerline will add to these impacts, and will result in additional fragmentation of the habitat. The additional powerline will therefore result in a moderate increase of the cumulative displacement impact of existing anthropogenic activities on Red List avifauna in the area.

### Collision

The cumulative impact of collision mortality on several Red List species in the greater area is likely to be moderate, although the actual figures are not known. It is for example not known how many vultures are killed annually through powerline collisions in the greater area, although the number of flights across and especially roosting on existing powerlines could be significant. Specific concern exists for vultures because, while they are more vulnerable to electrocutions than collisions, they are also vulnerable to collisions, especially in high risk areas such as in close proximity to vulture restaurants or at powerline roosts. The additional powerline will likely result in a moderate increase of the cumulative collision impact of existing powerlines on Red List avifauna in the greater area.

### 6.2.3 No-Go option

Should the proposed 400kV powerline not be constructed, the ecological integrity of the area as it currently exists will be maintained as far as avifauna is concerned. No additional negative impacts on Red List avifauna are foreseen as a result of the development not taking place.

# 7 ENVIRONMENTAL MANAGEMENT PLAN (EMP)

### 7.1 South Africa

	1	T_	T	Γ.	[
ACTIVITY	MITIGATION AND MANAGEMENT MEASURE	RESPONSIBLE	APPLICABLE	INCLUDE AS	MONITORING REQUIREMENTS
		PERSON	DEVELOPMENT	CONDITION OF	
			PHASE	AUTHORISATION	
Displacement of Red List	Measures to control noise and dust should be	Construction	Construction	Yes	None
· ·	applied according to current best practice in the				
destruction and disturbance		la.iago.			
associated with the					
	Maximum use should be made of existing access	Environmental			
	<u> </u>				
powerlines	roads and the construction of new roads should be	Control Officer			
	kept to a minimum as far as practical.				
	The recommendations of the ecological and				
	botanical specialist studies must be strictly				
	implemented, especially as far as limitation of the				
	construction footprint and rehabilitation of				
	disturbed areas is concerned.				
	• Prior to construction commencing, a walk-				
	through should be performed by the avifaunal				
	specialist to record any large raptor nests that				
	could be impacted by the construction of the				
	proposed powerline				
	proposed powerime				
	Should any nests be recorded, it would require				
	management of the potential impacts on the				
	1				
	breeding birds once construction commences,				
	which would necessitate the involvement of the				
	avifaunal specialist, and the Environmental				
	Control Officer. An effective communication				
	strategy should be implemented whereby the				
	avifaunal specialist is provided with a construction				
	schedule which will enable him/her to ascertain				
	when and where breeding priority raptors could be				
	impacted by the construction activities. This could				
	then be addressed through the timing of				
	1	1	1	l	

### Final Bird Impact Assessment Study: Botswana-South Africa (BOSA) Transmission Interconnection Project

ACTIVITY	MITIGATION AND MANAGEMENT MEASURE	RESPONSIBLE	APPLICABLE	INCLUDE AS	MONITORING REQUIREMENTS
		PERSON	DEVELOPMENT	CONDITION OF	:
			PHASE	AUTHORISATION	
	construction activities during critical periods of the				
	breeding cycle, once it has been established that				
	a particular nest is active				
Collisions of Red List	• A walk-through must be conducted by the	Construction	Construction	Yes	The powerline should be inspected once a year for a
avifauna with the earthwire of	avifaunal specialist after final pole positions have	manager	and Operation		minimum of two years by the avifaunal specialist to
the proposed 400kV	been determined, to demarcate sections of line				establish if there is any significant collision mortality, which
powerlines	that will need to be mitigated with Bird Flight	Environmental			may require additional mitigation. Thereafter the
	Diverters (BFDs).	Control Officer			frequency of inspections will be informed by the results of
					the first two years.
		Site			
		management			The detailed protocol to be followed for the inspections
					will be compiled by the avifaunal specialist prior to the first
		Avifaunal			inspection.
		specialist			
Electrocution of Red List	None are required				
avifauna on the powerlines					

### 7.2 Botswana

ACTIVITY	MITIGATION AND MANAGEMENT MEASURE	RESPONSIBLE	APPLICABLE	INCLUDE AS	MONITORING REQUIREMENTS
		PERSON	DEVELOPMENT	CONDITION OF	
			PHASE	AUTHORISATION	
Displacement of Red List	Measures to control noise and dust should be	Construction	Construction	Yes	None
avifauna due to habitat	applied according to current best practice in the	manager			
destruction and disturbance	industry.				
associated with the					
construction of the	Maximum use should be made of existing access	Environmental			
powerlines	roads and the construction of new roads should be	Control Officer			
	kept to a minimum as far as practical.				
	• The recommendations of the ecological and	Avifaunal			
	botanical specialist studies must be strictly	-			
	implemented, especially as far as limitation of the				
	construction footprint and rehabilitation of	Botswana			
	disturbed areas is concerned.				
	• Prior to construction commencing, a walk-				
	through should be performed by the avifaunal				
	specialist and a representative of BirdLife				
	Botswana to record any large raptor nests that				
	could be impacted by the construction of the				
	proposed powerline				
	Should any nests be recorded, it would require				
	management of the potential impacts on the				
	breeding birds once construction commences,				
	which would necessitate the involvement of the				
	avifaunal specialist, BirdLife Botswana and the				
	Environmental Control Officer. An effective				
	communication strategy should be implemented				
	whereby the avifaunal specialist is provided with a				
	construction schedule which will enable him/her to				
	ascertain when and where breeding priority				
	raptors could be impacted by the construction				
	activities. This could then be addressed through				
	the timing of construction activities during critical				
	·	ı	1	1	

### Final Bird Impact Assessment Study: Botswana-South Africa (BOSA) Transmission Interconnection Project

ACTIVITY	MITIGATION AND MANAGEMENT MEASURE	RESPONSIBLE	APPLICABLE	INCLUDE AS	MONITORING REQUIREMENTS
		PERSON	DEVELOPMENT	CONDITION OF	
			PHASE	AUTHORISATION	
	periods of the breeding cycle, once it has been				
	established that a particular nest is active				
Collisions of Red List	· A walk-through must be conducted by the	Construction	Construction	Yes	The powerline should be inspected once a year for a
avifauna with the earthwire of	avifaunal specialist and a representative of	manager	and Operation		minimum of two years by BirdLife Botswana to establish if
the proposed 400kV	BirdLife Botswana after final tower positions have				there is any significant collision mortality, which may
powerlines	been determined, to demarcate sections of line	Environmental			require additional mitigation. Thereafter the frequency of
	that will need to be mitigated with Bird Flight	Control Officer			inspections will be informed by the results of the first two
	Diverters (BFDs).				years.
		Site			
		management			The detailed protocol to be followed for the inspections
					will be compiled by the avifaunal specialist and BirdLife
		Avifaunal			Botswana prior to the first inspection.
		specialist and			
		BirdLife			
		Botswana			
Electrocution of Red List	None are required				
avifauna on the powerlines					

### 8 CONCLUSIONS

### 8.1.1 South Africa

In general, the habitat in which the proposed Watershed B substation and the BOSA 400kV power line corridor (Option C) are located is moderately sensitive from a potential bird impact perspective. The natural habitats are likely to support a diversity of Red List power line sensitive species. However, there is evidence of anthropogenic impacts in the broader area, particularly in the form of urbanisation, mining, cultivation and pastoral activities which is visible in the disturbed state of the natural habitat. The levels of disturbance associated with these land use practices are significant and have therefore had a negative impact on avifaunal diversity and abundance reflected in the low reporting rates for the majority of the power line sensitive Red List species.

Potential impacts affecting Red List avifauna requiring mitigation, relating to the construction and operation of the proposed power line include:

- Mortality due to collision of large terrestrial birds, vultures and waterbirds with the overhead power line during the operational phase; and
- Displacement as a result of habitat transformation and disturbance during the construction of the powerline.

The impact of the mortality of Red List avifauna due to collisions with the powerline is rated as Moderate negative pre-mitigation, but it can be reduced to Low negative after the application of mitigation measures. Mitigation measures include the following:

- High risk sections of power line must be identified by a qualified avifaunal specialist during the construction phase via a walk-through, once the tower positions have been finalized.
- If power line marking is required, bird flight diverters must be installed on the full span length on each of the conductors according to the Eskom Guidelines (see Appendix 4).
- Light and dark colour devices must be alternated so as to provide contrast against both dark and light backgrounds respectively. These devices must be installed as soon as the conductors are strung.
- The powerline should be inspected once a year for a minimum of two years by the avifaunal specialist to establish if there is any significant collision mortality, which may require the marking of additional sections. Thereafter the frequency of inspections will be informed by the results of the first two years.

The impact of displacement due to disturbance and habitat destruction is rated as Low negative, and it can be further reduced to Very Low – negative through the application of mitigation measures. Mitigation measures include the following:

- Measures to control noise and dust should be applied according to current best practice in the industry.
- Maximum use should be made of existing access roads and the construction of new roads should be kept to a minimum as far as practical.
- The recommendations of the ecological and botanical specialist studies must be strictly implemented, especially as far as limitation of the construction footprint and rehabilitation of disturbed areas is concerned.
- Prior to construction commencing, a walk-through should be performed by the avifaunal specialist to
  record any large raptor nests that could be impacted by the construction of the proposed powerline.
  Should any nests be recorded, it would require management of the potential impacts on the breeding
  birds once construction commences, which would necessitate the involvement of the avifaunal specialist,

and the Environmental Control Officer. An effective communication strategy should be implemented whereby the avifaunal specialist is provided with a construction schedule which will enable him/her to ascertain when and where breeding priority raptors could be impacted by the construction activities. This could then be addressed through the timing of construction activities during critical periods of the breeding cycle, once it has been established that a particular nest is active

The construction and operation of the proposed 400kV powerline should result in manageable impacts on Red List avifauna, provided the recommended mitigation measures are diligently implemented, including the monitoring requirements as detailed in the EMP.

#### 8.1.2 Botswana

In general, the habitat in which the proposed BOSA 400kV power line corridor (Option C) are located is moderately sensitive from a potential bird impact perspective. The natural habitats are likely to support a diversity of Red List power line sensitive species. However, there is evidence of anthropogenic impacts in the broader area, particularly in the form of urbanisation, cultivation and pastoral activities which is visible in the disturbed state of the natural habitat. The levels of disturbance associated with these land use practices are significant and have therefore had a negative impact on avifaunal diversity and abundance reflected in the low reporting rates for the majority of the power line sensitive Red List species.

Potential impacts affecting Red List avifauna requiring mitigation, relating to the construction and operation of the proposed power line include:

- Mortality due to collision of large terrestrial birds, vultures and waterbirds with the overhead power line during the operational phase; and
- Displacement as a result of habitat transformation and disturbance during the construction of the powerline.

The impact of the mortality of Red List avifauna due to collisions with the powerline is rated as Moderate negative pre-mitigation, but it can be reduced to Low negative after the application of mitigation measures. Mitigation measures include the following:

- High risk sections of power line must be identified by a qualified avifaunal specialist and a representative
  of BirdLife Botswana during the construction phase via a walk-through, once the tower positions have
  been finalized.
- If power line marking is required, bird flight diverters must be installed on the full span length on each of the conductors according to the Botswana Power Corporation guidelines, (or Eskom Guidelines, if the former have not yet been developed (see Appendix 4).
- Light and dark colour devices must be alternated so as to provide contrast against both dark and light backgrounds respectively. These devices must be installed as soon as the conductors are strung.
- The powerline should be inspected once a year for a minimum of two years by a representative of BirdLife
  Botswana establish if there is any significant collision mortality, which may require the marking of
  additional sections. Thereafter the frequency of inspections will be informed by the results of the first two
  years.

The impact of displacement due to disturbance and habitat destruction is rated as Low negative, and it can be further reduced to Very Low – negative through the application of mitigation measures. Mitigation measures include the following:

- Measures to control noise and dust should be applied according to current best practice in the industry.
- Maximum use should be made of existing access roads and the construction of new roads should be kept to a minimum as far as practical.
- The recommendations of the ecological and botanical specialist studies must be strictly implemented, especially as far as limitation of the construction footprint and rehabilitation of disturbed areas is concerned.
- Prior to construction commencing, a walk-through should be performed by the avifaunal specialist and a representative of BirdLife Botswana to record any large raptor nests that could be impacted by the construction of the proposed powerline. Should any nests be recorded, it would require management of the potential impacts on the breeding birds once construction commences, which would necessitate the involvement of the avifaunal specialist, BirdLife Botswana and the Environmental Control Officer. An effective communication strategy should be implemented whereby the avifaunal specialist is provided with a construction schedule which will enable him/her to ascertain when and where breeding priority raptors could be impacted by the construction activities. This could then be addressed through the timing of construction activities during critical periods of the breeding cycle, once it has been established that a particular nest is active

The construction and operation of the proposed 400kV powerline should result in manageable impacts on Red List avifauna, provided the recommended mitigation measures are diligently implemented, including the monitoring requirements as detailed in the EMP.

### 9 REFERENCES

- Alonso, J.A. & Alonso, C.A. 1999. Mitigation of bird collisions with transmission lines through groundwire marking. In: Birds and Power Lines Eds: M. Ferrer & G. F. E. Janss, Quercus, Madrid.
- Anderson, M.D. 2001. The effectiveness of two different marking devices to reduce large terrestrial bird collisions with overhead electricity cables in the eastern Karoo, South Africa. Draft report to Eskom Resources and Strategy Division. Johannesburg. South Africa.
- Aurecon South Africa (Pty) Ltd. 2016. Final Inception Report BOSA Transaction Advisory Services. 10 August, 2016.
- Avian Power Line Interaction Committee (APLIC). 1994. Mitigating Bird Collisions with Power Lines: The State of the Art in 1994. Edison Electric Institute. Washington D.C.
- Avian Power Line Interaction Committee (APLIC). 2012. Mitigating Bird Collisions with Power Lines:
   The State of the Art in 2012. Edison Electric Institute. Washington D.C.
- Barrientos, R., Alonso, J.C., Ponce, C., Palacín, C. 2011. Meta-Analysis of the effectiveness of marked wire in reducing avian collisions with power lines. Conservation Biology 25: 893-903.
- Barrientos, R., Ponce, C., Palacín, C., Martín, C.A., Martín, B. and Alonso, J.C. 2012. Wire marking results in a small but significant reduction in avian mortality at power lines: a BACI designed study. PLos One 7: 1-10.

- Beaulaurier, D.L. 1981. Mitigation of bird collisions with transmission lines. Bonneville Power Administration. U.S. Dept. of Energy
- BirdLife International. 2017. Important Bird Areas factsheet: Mannyelanong Hill. Downloaded from <a href="http://www.birdlife.org">http://www.birdlife.org</a> on 27/01/2017.
- BirdLife International. 2017. Important Bird Areas factsheet: South-east Bostwana. Downloaded from http://www.birdlife.org on 27/01/2017.
- Botswana Government, 2009, Fourth National Report to the Convention on Biological Diversity, Ministry of Environment Wildlife and Tourism, Gaborone.
- Botswana Government, 2012, Selected Botswana Biodiversity Indicators 2011, Department of Environmental Affairs, Ministry of Environment Wildlife and Tourism, Gaborone, Botswana.
- Hancock, P., 2008, The status of globally and nationally threatened birds in Botswana, BirdLife Botswana.
- Harrison, J.A., Allan, D.G., Underhill, L.G., Herremans, M., Tree, A.J., Parker, V and Brown, C.J. (eds).
   1997. The atlas of southern African birds. Vol. 1&2. BirdLife South Africa: Johannesburg.
- Herremans, M. and Herremans-Tonnoeyr, D., 2000, Land use and the conservation status of raptors in Botswana, *Biological Conservation 94: 31–41.*
- Herremans, M., 1998, Conservation status of birds in Botswana in relation to land use, *Biological Conservation 86:* 139–160.
- Hobbs, J.C.A. and Ledger J.A. 1986a. The Environmental Impact of Linear Developments; Power lines and Avifauna. (Third International Conference on Environmental Quality and Ecosystem Stability. Israel, June 1986).
- Hobbs, J.C.A. and Ledger J.A. 1986b. "Power lines, Birdlife and the Golden Mean." Fauna and Flora, 44, pp 23-27.
- Jenkins, A.R., Smallie, J.J. & Diamond, M. 2010. Avian collisions with power lines: a global review of causes and mitigation with a South African perspective. *Bird Conservation International* 20: 263-278.
- Koops, F.B.J. & De Jong, J. 1982. Vermindering van draadslachtoffers door markering van hoogspanningsleidingen in de omgeving van Heerenveen. Electrotechniek 60 (12): 641 646.
- Kootsositse V. M., Hancock, P. & L. Rutina. (2008) 2008 Status Report for Protected Important Bird Areas in Botswana. Prepared with Funding from the European Commission EuropeAid/ENV/2007/132-278 (Unpublished).
- Kruger, R. and Van Rooyen, C.S. 1998. Evaluating the risk that existing power lines pose to large raptors by using risk assessment methodology: the Molopo Case Study. (5<sup>th</sup> World Conference on Birds of Prey and Owls: 4 - 8 August 1998. Midrand, South Africa.)
- Kruger, R. 1999. Towards solving raptor electrocutions on Eskom Distribution Structures in South Africa.
   M. Phil. Mini-thesis. University of the Orange Free State. Bloemfontein. South Africa.

- Ledger, J. 1983. Guidelines for Dealing with Bird Problems of Transmission Lines and Towers. Escom Test and Research Division Technical Note TRR/N83/005.
- Ledger, J.A. and Annegarn H.J. 1981. "Electrocution Hazards to the Cape Vulture (Gyps coprotheres) in South Africa". Biological Conservation, 20, pp15-24.
- Ledger, J.A. 1984. "Engineering Solutions to the problem of Vulture Electrocutions on Electricity Towers."
   The Certificated Engineer, 57, pp 92-95.
- Marnewick, M.D., Retief E.F., Theron N.T., Wright D.R., Anderson T.A. 2015. Important Bird and Biodiversity Areas of South Africa. Johannesburg: BirdLife South Africa.
- Martin, G.R., Shaw, J.M. 2010. Bird collisions with power lines: Failing to see the way ahead?. Biol. Conserv. (2010), doi:10.1016/j.biocon.2010.07.014.
- Phipps WL, Wolter K, Michael MD, MacTavish LM, Yarnell RW (2013) Do Power Lines and Protected Areas Present a Catch-22 Situation for Cape Vultures (*Gyps coprotheres*)? PLoS ONE 8(10): e76794. doi:10.1371/journal.pone.0076794
- Shaw, J.M. 2013. Power line collisions in the Karoo: Conserving Ludwig's Bustard. Unpublished PhD thesis. Percy FitzPatrick Institute of African Ornithology, Department of Biological Sciences, Faculty of Science University of Cape Town May 2013.
- Smallie, J. & Strugnell, L. 2011. Use of camera traps to investigate Cape Vulture roosting behaviour.
   Unpublished Eskom Research Report. Johannesburg
- Sporer, M.K., Dwyer, J.F., Gerber, B.D, Harness, R.E, Pandey, A.K, Marking Power Lines to Reduce Avian Collisions Near the Audubon National Wildlife Refuge, North Dakota. Wildlife Society Bulletin 37(4):796–804; 2013; DOI: 10.1002/wsb.329.
- Taylor, M.R., Peacock, F. and Wanless, R.M. (eds) 2015. The Eskom Red Data Book of Birds of South Africa, Lesotho and Swaziland. BirdLife South Africa, Johannesburg.
- Tyler, S & Borello, W. 2000. The Red Data list of birds in Botswana. A proposal by the Botswana Bird Club. Babbler 37. 2000.
- Van Rooyen, C.S. and Ledger, J.A. 1999. "Birds and utility structures: Developments in southern Africa" in Ferrer, M. & G..F.M. Janns. (eds.) Birds and Power lines. Quercus: Madrid, Spain, pp 205-230
- Van Rooyen, C.S. 1998. Raptor mortality on power lines in South Africa. (5<sup>th</sup> World Conference on Birds of Prey and Owls: 4 8 August 1998. Midrand, South Africa.)
- Van Rooyen, C.S. 1999. An overview of the Eskom EWT Strategic Partnership in South Africa. (EPRI Workshop on Avian Interactions with Utility Structures 2-3 December 1999, Charleston, South Carolina.)
- Van Rooyen, C.S. 2000. "An overview of Vulture Electrocutions in South Africa." Vulture News, 43, pp 5-22. Vulture Study Group: Johannesburg, South Africa.
- Van Rooyen, C.S. 2004. The Management of Wildlife Interactions with overhead lines. In The fundamentals and practice of Overhead Line Maintenance (132kV and above), pp217-245. Eskom Technology, Services International, Johannesburg.

- Verdoorn, G.H. 1996. Mortality of Cape Griffons Gyps coprotheres and African Whitebacked Vultures
   *Pseudogyps africanus* on 88kV and 132kV power lines in Western Transvaal, South Africa, and mitigation
   measures to prevent future problems. (2<sup>nd</sup> International Conference on Raptors: 2-5 October 1996.
   Urbino, Italy.)
- Weare, P.R., and Yalala, A. 2009. Provisional Vegetation Map of Botswana. Botswana Notes Rec. 3: 131-152



### **APPENDIX 1: BIRD HABITATS**



Figure 1: An agricultural clearing near the proposed Watershed B substation.



Figure 2: Commercial agriculture in the South African section of the study area



Figure 3: Woodland in the South African section of the study area.



Figure 4: An example of a large water body, the Kromellenboog Dam in the greater study area in South Africa.



Figure 5: A wetland in the South African section of the study area.



Figure 6: Grassland in the South African section of the study area.



Figure 7: The Ngotwane River in the greater study area in Botswana.



Figure 8: Subsistence agriculture in Botswana.



Figure 9: Alien trees in the South African study area.



Figure 10: A rocky outcrop in the greater study area in Botswana.

APPENDIX 2: SPECIES LIST

Species	Taxonomic name	Reporting rate
Apalis, Bar-throated	Apalis thoracica	3.31
Avocet, Pied	Recurvirostra avosetta	1.52
Babbler, Arrow-marked	Turdoides jardineii	43.17
Babbler, Southern Pied	Turdoides bicolor	42.90
Barbet, Acacia Pied	Tricholaema leucomelas	43.17
Barbet, Black-collared	Lybius torquatus	21.66
Barbet, Crested	Trachyphonus vaillantii	52.41
Bateleur, Bateleur	Terathopius ecaudatus	0.55
Batis, Chinspot	Batis molitor	47.17
Batis, Pririt	Batis pririt	1.10
Bee-eater, Blue-cheeked	Merops persicus	5.52
Bee-eater, European	Merops apiaster	33.38
Bee-eater, Little	Merops pusillus	9.10
Bee-eater, Southern Carmine	Merops nubicoides	0.41
Bee-eater, Swallow-tailed	Merops hirundineus	1.52
Bee-eater, White-fronted	Merops bullockoides	1.66
Bishop, Southern Red	Euplectes orix	7.03
Bishop, Yellow-crowned	Euplectes afer	2.34
Bittern, Dwarf	Ixobrychus sturmii	0.14
Bittern, Little	Ixobrychus minutus	1.38
Bokmakierie, Bokmakierie	Telophorus zeylonus	5.38
Boubou, Southern	Laniarius ferrugineus	15.45
Brubru, Brubru	Nilaus afer	21.10
Buffalo-weaver, Red-billed	Bubalornis niger	25.38
Bulbul, African Red-eyed	Pycnonotus nigricans	44.28
Bulbul, Dark-capped	Pycnonotus tricolor	24.83
Bunting, Cape	Emberiza capensis	0.41

Punting Cinnomon broaded	Emberiza tahapisi	24.14
Bunting, Cinnamon-breasted  Bunting, Golden-breasted	Emberiza flaviventris	35.17
Bunting, Golden-breasted  Bunting, Lark-like	Emberiza impetuani	6.34
Bush-shrike, Grey-headed	Malaconotus blanchoti	9.52
Bush-shrike, Orange-breasted	Telophorus sulfureopectus	9.38
Bustard. Kori	Ardeotis kori	8.55
Buttonquail, Kurrichane	Turnix sylvaticus	4.41
Buzzard, Jackal	Buteo rufofuscus	0.28
Buzzard, Lizard	Kaupifalco monogrammicus	0.28
Buzzard, Steppe	Buteo vulpinus	17.24
Camaroptera, Green-backed	Camaroptera brachyura	0.14
Camaroptera, Grey-backed	Camaroptera brevicaudata	20.97
Canary, Black-throated	Crithagra atrogularis	34.62
Canary, Yellow	Crithagra flaviventris	12.55
Canary, Yellow-fronted	Crithagra mozambicus	28.14
Chat, Anteating	Myrmecocichla formicivora	14.07
Chat, Familiar	Cercomela familiaris	25.93
Cisticola, Cloud	Cisticola textrix	0.69
Cisticola, Desert	Cisticola aridulus	16.00
Cisticola, Lazy	Cisticola aberrans	1.24
Cisticola, Levaillant's	Cisticola tinniens	1.79
Cisticola, Rattling	Cisticola chiniana	51.45
Cisticola, Tinkling	Cisticola rufilatus	2.34
Cisticola, Wailing	Cisticola lais	0.41
Cisticola, Zitting	Cisticola juncidis	12.97
Cliff-chat, Mocking	Thamnolaea cinnamomeiventris	4.55
Cliff-swallow, South African	Hirundo spilodera	1.93
Coot, Red-knobbed	Fulica cristata	13.24
Cormorant, Reed	Phalacrocorax africanus	7.17
		Reporting
	_	
Species	Taxonomic name	rate
Cormorant, White-breasted	Phalacrocorax carbo	4.14
Cormorant, White-breasted Coucal, Burchell's	Phalacrocorax carbo Centropus burchellii	4.14 13.66
Cormorant, White-breasted Coucal, Burchell's Courser, Bronze-winged	Phalacrocorax carbo Centropus burchellii Rhinoptilus chalcopterus	4.14 13.66 1.93
Cormorant, White-breasted Coucal, Burchell's Courser, Bronze-winged Courser, Double-banded	Phalacrocorax carbo Centropus burchellii Rhinoptilus chalcopterus Rhinoptilus africanus	4.14 13.66 1.93 4.55
Cormorant, White-breasted Coucal, Burchell's Courser, Bronze-winged Courser, Double-banded Courser, Temminck's	Phalacrocorax carbo Centropus burchellii Rhinoptilus chalcopterus Rhinoptilus africanus Cursorius temminckii	4.14 13.66 1.93 4.55 3.17
Cormorant, White-breasted Coucal, Burchell's Courser, Bronze-winged Courser, Double-banded Courser, Temminck's Crake, African	Phalacrocorax carbo Centropus burchellii Rhinoptilus chalcopterus Rhinoptilus africanus Cursorius temminckii Crecopsis egregia	4.14 13.66 1.93 4.55 3.17 0.28
Cormorant, White-breasted Coucal, Burchell's Courser, Bronze-winged Courser, Double-banded Courser, Temminck's Crake, African Crake, Black	Phalacrocorax carbo Centropus burchellii Rhinoptilus chalcopterus Rhinoptilus africanus Cursorius temminckii Crecopsis egregia Amauromis flavirostris	4.14 13.66 1.93 4.55 3.17 0.28 7.72
Cormorant, White-breasted Coucal, Burchell's Courser, Bronze-winged Courser, Double-banded Courser, Temminck's Crake, African Crake, Black Crombec, Long-billed	Phalacrocorax carbo Centropus burchellii Rhinoptilus chalcopterus Rhinoptilus africanus Cursorius temminckii Crecopsis egregia Amaurornis flavirostris Sylvietta rufescens	4.14 13.66 1.93 4.55 3.17 0.28 7.72 48.41
Cormorant, White-breasted Coucal, Burchell's Courser, Bronze-winged Courser, Double-banded Courser, Temminck's Crake, African Crake, Black Crombec, Long-billed Crow, Cape	Phalacrocorax carbo Centropus burchellii Rhinoptilus chalcopterus Rhinoptilus africanus Cursorius temminckii Crecopsis egregia Amaurornis flavirostris Sylvietta rufescens Corvus capensis	4.14 13.66 1.93 4.55 3.17 0.28 7.72 48.41 0.97
Cormorant, White-breasted Coucal, Burchell's Courser, Bronze-winged Courser, Double-banded Courser, Temminck's Crake, African Crake, Black Crombec, Long-billed Crow, Cape Crow, Pied	Phalacrocorax carbo Centropus burchellii Rhinoptilus chalcopterus Rhinoptilus africanus Cursorius temminckii Crecopsis egregia Amaurornis flavirostris Sylvietta rufescens Corvus capensis Corvus albus	4.14 13.66 1.93 4.55 3.17 0.28 7.72 48.41 0.97 62.21
Cormorant, White-breasted Coucal, Burchell's Courser, Bronze-winged Courser, Double-banded Courser, Temminck's Crake, African Crake, Black Crombec, Long-billed Crow, Cape Crow, Pied Cuckoo, African	Phalacrocorax carbo Centropus burchellii Rhinoptilus chalcopterus Rhinoptilus africanus Cursorius temminckii Crecopsis egregia Amaurornis flavirostris Sylvietta rufescens Corvus capensis Corvus albus Cuculus gularis	4.14 13.66 1.93 4.55 3.17 0.28 7.72 48.41 0.97 62.21 3.31
Cormorant, White-breasted Coucal, Burchell's Courser, Bronze-winged Courser, Double-banded Courser, Temminck's Crake, African Crake, Black Crombec, Long-billed Crow, Cape Crow, Pied Cuckoo, African Cuckoo, Black	Phalacrocorax carbo Centropus burchellii Rhinoptilus chalcopterus Rhinoptilus africanus Cursorius temminckii Crecopsis egregia Amaurornis flavirostris Sylvietta rufescens Corvus capensis Curus gularis Cuculus gularis Cuculus clamosus	4.14 13.66 1.93 4.55 3.17 0.28 7.72 48.41 0.97 62.21 3.31 14.21
Cormorant, White-breasted Coucal, Burchell's Courser, Bronze-winged Courser, Double-banded Courser, Temminck's Crake, African Crake, Black Crombec, Long-billed Crow, Cape Crow, Pied Cuckoo, African Cuckoo, Black Cuckoo, Common	Phalacrocorax carbo Centropus burchellii Rhinoptilus chalcopterus Rhinoptilus africanus Cursorius temminckii Crecopsis egregia Amaurornis flavirostris Sylvietta rufescens Corvus capensis Corvus albus Cuculus gularis Cuculus clamosus Cuculus canorus	4.14 13.66 1.93 4.55 3.17 0.28 7.72 48.41 0.97 62.21 3.31 14.21 0.14
Cormorant, White-breasted Coucal, Burchell's Courser, Bronze-winged Courser, Double-banded Courser, Temminck's Crake, African Crake, Black Crombec, Long-billed Crow, Cape Crow, Pied Cuckoo, African Cuckoo, Black Cuckoo, Common Cuckoo, Diderick	Phalacrocorax carbo Centropus burchellii Rhinoptilus chalcopterus Rhinoptilus africanus Cursorius temminckii Crecopsis egregia Amaurornis flavirostris Sylvietta rufescens Corvus capensis Corvus albus Cuculus gularis Cuculus clamosus Cuculus canorus Chrysococcyx caprius	4.14 13.66 1.93 4.55 3.17 0.28 7.72 48.41 0.97 62.21 3.31 14.21 0.14 28.28
Cormorant, White-breasted Coucal, Burchell's Courser, Bronze-winged Courser, Double-banded Courser, Temminck's Crake, African Crake, Black Crombec, Long-billed Crow, Cape Crow, Pied Cuckoo, African Cuckoo, Black Cuckoo, Common Cuckoo, Diderick Cuckoo, Great Spotted	Phalacrocorax carbo Centropus burchellii Rhinoptilus chalcopterus Rhinoptilus africanus Cursorius temminckii Crecopsis egregia Amaurornis flavirostris Sylvietta rufescens Corvus capensis Corvus albus Cuculus gularis Cuculus clamosus Cuculus canorus Chrysococcyx caprius Clamator glandarius	4.14 13.66 1.93 4.55 3.17 0.28 7.72 48.41 0.97 62.21 3.31 14.21 0.14 28.28 2.21
Cormorant, White-breasted Coucal, Burchell's Courser, Bronze-winged Courser, Double-banded Courser, Temminck's Crake, African Crake, Black Crombec, Long-billed Crow, Cape Crow, Pied Cuckoo, African Cuckoo, Black Cuckoo, Common Cuckoo, Diderick Cuckoo, Great Spotted Cuckoo, Jacobin	Phalacrocorax carbo Centropus burchellii Rhinoptilus chalcopterus Rhinoptilus africanus Cursorius temminckii Crecopsis egregia Amauromis flavirostris Sylvietta rufescens Corvus capensis Corvus albus Cuculus gularis Cuculus clamosus Cuculus canorus Chrysococcyx caprius Clamator glandarius Clamator jacobinus	4.14 13.66 1.93 4.55 3.17 0.28 7.72 48.41 0.97 62.21 3.31 14.21 0.14 28.28 2.21 17.38
Cormorant, White-breasted Coucal, Burchell's Courser, Bronze-winged Courser, Double-banded Courser, Temminck's Crake, African Crake, Black Crombec, Long-billed Crow, Cape Crow, Pied Cuckoo, African Cuckoo, Black Cuckoo, Common Cuckoo, Diderick Cuckoo, Great Spotted Cuckoo, Klaas's	Phalacrocorax carbo Centropus burchellii Rhinoptilus chalcopterus Rhinoptilus africanus Cursorius temminckii Crecopsis egregia Amaurornis flavirostris Sylvietta rufescens Corvus capensis Corvus albus Cuculus gularis Cuculus clamosus Cuculus canorus Chrysococcyx caprius Clamator glandarius Chrysococcyx klaas	4.14 13.66 1.93 4.55 3.17 0.28 7.72 48.41 0.97 62.21 3.31 14.21 0.14 28.28 2.21 17.38 6.90
Cormorant, White-breasted Coucal, Burchell's Courser, Bronze-winged Courser, Double-banded Courser, Temminck's Crake, African Crake, Black Crombec, Long-billed Crow, Cape Crow, Pied Cuckoo, African Cuckoo, Black Cuckoo, Common Cuckoo, Diderick Cuckoo, Great Spotted Cuckoo, Klaas's Cuckoo, Levaillant's	Phalacrocorax carbo Centropus burchellii Rhinoptilus chalcopterus Rhinoptilus africanus Cursorius temminckii Crecopsis egregia Amaurornis flavirostris Sylvietta rufescens Corvus capensis Corvus albus Cuculus gularis Cuculus clamosus Cuculus canorus Chrysococcyx caprius Clamator jacobinus Chrysococcyx klaas Clamator levaillantii	4.14 13.66 1.93 4.55 3.17 0.28 7.72 48.41 0.97 62.21 3.31 14.21 0.14 28.28 2.21 17.38 6.90 4.28
Cormorant, White-breasted Coucal, Burchell's Courser, Bronze-winged Courser, Double-banded Courser, Temminck's Crake, African Crake, Black Crombec, Long-billed Crow, Cape Crow, Pied Cuckoo, African Cuckoo, Black Cuckoo, Common Cuckoo, Diderick Cuckoo, Great Spotted Cuckoo, Klaas's Cuckoo, Red-chested	Phalacrocorax carbo Centropus burchellii Rhinoptilus chalcopterus Rhinoptilus africanus Cursorius temminckii Crecopsis egregia Amauromis flavirostris Sylvietta rufescens Corvus capensis Corvus albus Cuculus gularis Cuculus camosus Cuculus canorus Chrysococcyx caprius Clamator glandarius Clamator jacobinus Chrysococcyx klaas Clamator levaillantii Cuculus solitarius	4.14 13.66 1.93 4.55 3.17 0.28 7.72 48.41 0.97 62.21 3.31 14.21 0.14 28.28 2.21 17.38 6.90 4.28 14.21
Cormorant, White-breasted Coucal, Burchell's Courser, Bronze-winged Courser, Double-banded Courser, Temminck's Crake, African Crake, Black Crombec, Long-billed Crow, Cape Crow, Pied Cuckoo, African Cuckoo, Black Cuckoo, Common Cuckoo, Diderick Cuckoo, Great Spotted Cuckoo, Levaillant's Cuckoo, Red-chested Cuckoo, Sed-chested Cuckoo-shrike, Black	Phalacrocorax carbo Centropus burchellii Rhinoptilus chalcopterus Rhinoptilus africanus Cursorius temminckii Crecopsis egregia Amaurornis flavirostris Sylvietta rufescens Corvus capensis Curus gularis Cuculus gularis Cuculus canorus Chrysococcyx caprius Clamator glandarius Clamator jacobinus Chrysococcyx klaas Clamator levaillantii Cuculus solitarius Campephaga flava	4.14 13.66 1.93 4.55 3.17 0.28 7.72 48.41 0.97 62.21 3.31 14.21 0.14 28.28 2.21 17.38 6.90 4.28 14.21 4.28
Cormorant, White-breasted Coucal, Burchell's Courser, Bronze-winged Courser, Double-banded Courser, Temminck's Crake, African Crake, Black Crombec, Long-billed Crow, Cape Crow, Pied Cuckoo, African Cuckoo, Black Cuckoo, Common Cuckoo, Diderick Cuckoo, Great Spotted Cuckoo, Klaas's Cuckoo, Red-chested Cuckoo-shrike, Black Darter, African	Phalacrocorax carbo Centropus burchellii Rhinoptilus chalcopterus Rhinoptilus africanus Cursorius temminckii Crecopsis egregia Amaurornis flavirostris Sylvietta rufescens Corvus capensis Corvus albus Cuculus gularis Cuculus clamosus Cuculus canorus Chrysococcyx caprius Clamator glandarius Clamator jacobinus Chrysococcyx klaas Clamator levaillantii Cuculus solitarius Campephaga flava Anhinga rufa	4.14 13.66 1.93 4.55 3.17 0.28 7.72 48.41 0.97 62.21 3.31 14.21 0.14 28.28 2.21 17.38 6.90 4.28 14.21 4.28 3.59
Cormorant, White-breasted Coucal, Burchell's Courser, Bronze-winged Courser, Double-banded Courser, Temminck's Crake, African Crake, Black Crombec, Long-billed Crow, Cape Crow, Pied Cuckoo, African Cuckoo, Black Cuckoo, Common Cuckoo, Diderick Cuckoo, Great Spotted Cuckoo, Klaas's Cuckoo, Levaillant's Cuckoo, Red-chested Cuckoo-shrike, Black Darter, African Dove, Laughing	Phalacrocorax carbo Centropus burchellii Rhinoptilus chalcopterus Rhinoptilus africanus Cursorius temminckii Crecopsis egregia Amaurornis flavirostris Sylvietta rufescens Corvus capensis Corvus albus Cuculus gularis Cuculus clamosus Cuculus canorus Chrysococcyx caprius Clamator glandarius Clamator jacobinus Chrysococcyx klaas Clamator levaillantii Cuculus solitarius Campephaga flava Anhinga rufa Streptopelia senegalensis	4.14 13.66 1.93 4.55 3.17 0.28 7.72 48.41 0.97 62.21 3.31 14.21 0.14 28.28 2.21 17.38 6.90 4.28 14.21 4.28 3.59 76.55
Cormorant, White-breasted Coucal, Burchell's Courser, Bronze-winged Courser, Double-banded Courser, Temminck's Crake, African Crake, Black Crombec, Long-billed Crow, Cape Crow, Pied Cuckoo, African Cuckoo, Black Cuckoo, Common Cuckoo, Diderick Cuckoo, Great Spotted Cuckoo, Jacobin Cuckoo, Levaillant's Cuckoo, Red-chested Cuckoo-shrike, Black Darter, African Dove, Laughing Dove, Namaqua	Phalacrocorax carbo Centropus burchellii Rhinoptilus chalcopterus Rhinoptilus africanus Cursorius temminckii Crecopsis egregia Amaurornis flavirostris Sylvietta rufescens Corvus capensis Corvus albus Cuculus gularis Cuculus canorus Chrysococcyx caprius Clamator glandarius Clamator jacobinus Chrysococcyx klaas Clamator levaillantii Cuculus solitarius Campephaga flava Anhinga rufa Streptopelia senegalensis Oena capensis	4.14 13.66 1.93 4.55 3.17 0.28 7.72 48.41 0.97 62.21 3.31 14.21 0.14 28.28 2.21 17.38 6.90 4.28 14.21 4.28 3.59 76.55 29.10
Cormorant, White-breasted Coucal, Burchell's Courser, Bronze-winged Courser, Double-banded Courser, Temminck's Crake, African Crake, Black Crombec, Long-billed Crow, Cape Crow, Pied Cuckoo, African Cuckoo, Black Cuckoo, Common Cuckoo, Diderick Cuckoo, Jacobin Cuckoo, Klaas's Cuckoo, Levaillant's Cuckoo, Red-chested Cuckoo-shrike, Black Darter, African Dove, Laughing Dove, Namaqua Dove, Red-eyed	Phalacrocorax carbo Centropus burchellii Rhinoptilus chalcopterus Rhinoptilus africanus Cursorius temminckii Crecopsis egregia Amaurornis flavirostris Sylvietta rufescens Corvus capensis Corvus albus Cuculus gularis Cuculus clamosus Cuculus canorus Chrysococcyx caprius Clamator glandarius Clamator jacobinus Chrysococcyx klaas Clamator levaillantii Cuculus solitarius Campephaga flava Anhinga rufa Streptopelia senegalensis Oena capensis Streptopelia semitorquata	4.14 13.66 1.93 4.55 3.17 0.28 7.72 48.41 0.97 62.21 3.31 14.21 0.14 28.28 2.21 17.38 6.90 4.28 14.21 4.28 3.59 76.55 29.10 41.38
Cormorant, White-breasted Coucal, Burchell's Courser, Bronze-winged Courser, Double-banded Courser, Temminck's Crake, African Crake, Black Crombec, Long-billed Crow, Cape Crow, Pied Cuckoo, African Cuckoo, Black Cuckoo, Common Cuckoo, Diderick Cuckoo, Great Spotted Cuckoo, Klaas's Cuckoo, Levaillant's Cuckoo, Red-chested Cuckoo-shrike, Black Darter, African Dove, Laughing Dove, Namaqua Dove, Red-eyed Dove, Rock	Phalacrocorax carbo Centropus burchellii Rhinoptilus chalcopterus Rhinoptilus africanus Cursorius temminckii Crecopsis egregia Amauromis flavirostris Sylvietta rufescens Corvus capensis Corvus albus Cuculus gularis Cuculus clamosus Cuculus canorus Chrysococcyx caprius Clamator glandarius Clamator jacobinus Chrysococcyx klaas Clamator levaillantii Cuculus solitarius Campephaga flava Anhinga rufa Streptopelia senegalensis Oena capensis Streptopelia semitorquata Columba livia	4.14 13.66 1.93 4.55 3.17 0.28 7.72 48.41 0.97 62.21 3.31 14.21 0.14 28.28 2.21 17.38 6.90 4.28 14.21 4.28 3.59 76.55 29.10 41.38 3.72
Cormorant, White-breasted Coucal, Burchell's Courser, Bronze-winged Courser, Double-banded Courser, Temminck's Crake, African Crake, Black Crombec, Long-billed Crow, Cape Crow, Pied Cuckoo, African Cuckoo, Black Cuckoo, Common Cuckoo, Diderick Cuckoo, Great Spotted Cuckoo, Haas's Cuckoo, Levaillant's Cuckoo, Red-chested Cuckoo-shrike, Black Darter, African Dove, Laughing Dove, Namaqua Dove, Red-eyed Dove, Rock Drongo, Fork-tailed	Phalacrocorax carbo Centropus burchellii Rhinoptilus chalcopterus Rhinoptilus africanus Cursorius temminckii Crecopsis egregia Amauromis flavirostris Sylvietta rufescens Corvus capensis Corvus albus Cuculus gularis Cuculus clamosus Cuculus canorus Chrysococcyx caprius Clamator glandarius Clamator jacobinus Chrysococcyx klaas Clamator levaillantii Cuculus solitarius Campephaga flava Anhinga rufa Streptopelia senegalensis Oena capensis Streptopelia semitorquata Columba livia Dicrurus adsimilis	4.14 13.66 1.93 4.55 3.17 0.28 7.72 48.41 0.97 62.21 3.31 14.21 0.14 28.28 2.21 17.38 6.90 4.28 14.21 4.28 3.59 76.55 29.10 41.38 3.72 59.72
Cormorant, White-breasted Coucal, Burchell's Courser, Bronze-winged Courser, Double-banded Courser, Temminck's Crake, African Crake, Black Crombec, Long-billed Crow, Cape Crow, Pied Cuckoo, African Cuckoo, Black Cuckoo, Common Cuckoo, Diderick Cuckoo, Great Spotted Cuckoo, Klaas's Cuckoo, Levaillant's Cuckoo, Red-chested Cuckoo-shrike, Black Darter, African Dove, Laughing Dove, Namaqua Dove, Red-eyed Dove, Rock	Phalacrocorax carbo Centropus burchellii Rhinoptilus chalcopterus Rhinoptilus africanus Cursorius temminckii Crecopsis egregia Amauromis flavirostris Sylvietta rufescens Corvus capensis Corvus albus Cuculus gularis Cuculus clamosus Cuculus canorus Chrysococcyx caprius Clamator glandarius Clamator jacobinus Chrysococcyx klaas Clamator levaillantii Cuculus solitarius Campephaga flava Anhinga rufa Streptopelia senegalensis Oena capensis Streptopelia semitorquata Columba livia	4.14 13.66 1.93 4.55 3.17 0.28 7.72 48.41 0.97 62.21 3.31 14.21 0.14 28.28 2.21 17.38 6.90 4.28 14.21 4.28 3.59 76.55 29.10 41.38 3.72

Duck, Fulvous	Dendrocygna bicolor	0.28
Duck, Maccoa	Oxyura maccoa	1.10
Duck, White-backed	Thalassornis leuconotus	0.14
Duck, White-faced	Dendrocygna viduata	15.59
Duck, Yellow-billed	Anas undulata	22.21
Eagle, Booted	Aquila pennatus	0.97
Eagle, Lesser Spotted	Aquila pomarina	0.41
Eagle, Martial	Polemaetus bellicosus	2.34
Eagle, Steppe	Aquila nipalensis	0.83
Eagle, Tawny	Aquila rapax	2.76
Eagle, Verreaux's	Aquila verreauxii	1.93
Eagle, Wahlberg's	Aquila wahlbergi	7.72
Eagle-owl, Spotted	Bubo africanus	9.38
Eagle-owl, Verreaux's	Bubo lacteus	0.97
Egret, Cattle	Bubulcus ibis	23.72
Egret, Great	Egretta alba	2.48
Egret, Little	Egretta garzetta	3.86
Egret, Yellow-billed	Egretta intermedia	0.83
Eremomela, Burnt-necked	Eremomela usticollis	20.28
Eremomela, Yellow-bellied	Eremomela icteropygialis	3.31
Falcon, Amur	Falco amurensis	3.31
Falcon, Lanner	Falco biarmicus	8.14
Falcon, Peregrine	Falco peregrinus	0.83
Falcon, Red-footed	Falco vespertinus	0.28
Finch, Cuckoo	Anomalospiza imberbis	0.14
Finch, Cut-throat	Amadina fasciata	1.93
Finch, Red-headed	Amadina erythrocephala	7.72
Finch, Scaly-feathered	Sporopipes squamifrons	32.83
Firefinch, African	Lagonosticta rubricata	0.69
Firefinch, Jameson's	Lagonosticta rhodopareia	8.83
	Tawanamia nama	Reporting
Species	Taxonomic name	rate
Species Firefinch, Red-billed	Lagonosticta senegala	<b>rate</b> 15.45
Species Firefinch, Red-billed Fiscal, Common (Southern)	Lagonosticta senegala Lanius collaris	15.45 22.76
Species Firefinch, Red-billed Fiscal, Common (Southern) Fish-eagle, African	Lagonosticta senegala Lanius collaris Haliaeetus vocifer	rate 15.45 22.76 6.07
Species Firefinch, Red-billed Fiscal, Common (Southern) Fish-eagle, African Flamingo, Greater	Lagonosticta senegala Lanius collaris Haliaeetus vocifer Phoenicopterus ruber	15.45 22.76 6.07 1.66
Species Firefinch, Red-billed Fiscal, Common (Southern) Fish-eagle, African Flamingo, Greater Flamingo, Lesser	Lagonosticta senegala Lanius collaris Haliaeetus vocifer Phoenicopterus ruber Phoenicopterus minor	15.45 22.76 6.07 1.66 0.41
Species Firefinch, Red-billed Fiscal, Common (Southern) Fish-eagle, African Flamingo, Greater Flamingo, Lesser Flycatcher, Chat	Lagonosticta senegala Lanius collaris Haliaeetus vocifer Phoenicopterus ruber Phoenicopterus minor Bradornis infuscatus	15.45 22.76 6.07 1.66 0.41
Species Firefinch, Red-billed Fiscal, Common (Southern) Fish-eagle, African Flamingo, Greater Flamingo, Lesser Flycatcher, Chat Flycatcher, Fairy	Lagonosticta senegala Lanius collaris Haliaeetus vocifer Phoenicopterus ruber Phoenicopterus minor Bradornis infuscatus Stenostira scita	15.45 22.76 6.07 1.66 0.41 0.41 0.69
Species Firefinch, Red-billed Fiscal, Common (Southern) Fish-eagle, African Flamingo, Greater Flamingo, Lesser Flycatcher, Chat Flycatcher, Fairy Flycatcher, Fiscal	Lagonosticta senegala Lanius collaris Haliaeetus vocifer Phoenicopterus ruber Phoenicopterus minor Bradornis infuscatus Stenostira scita Sigelus silens	15.45 22.76 6.07 1.66 0.41 0.41 0.69
Species Firefinch, Red-billed Fiscal, Common (Southern) Fish-eagle, African Flamingo, Greater Flamingo, Lesser Flycatcher, Chat Flycatcher, Fairy Flycatcher, Fiscal Flycatcher, Marico	Lagonosticta senegala Lanius collaris Haliaeetus vocifer Phoenicopterus ruber Phoenicopterus minor Bradornis infuscatus Stenostira scita Sigelus silens Bradornis mariquensis	15.45 22.76 6.07 1.66 0.41 0.41 0.69 15.72
Species Firefinch, Red-billed Fiscal, Common (Southern) Fish-eagle, African Flamingo, Greater Flamingo, Lesser Flycatcher, Chat Flycatcher, Fairy Flycatcher, Fiscal Flycatcher, Marico Flycatcher, Pale	Lagonosticta senegala Lanius collaris Haliaeetus vocifer Phoenicopterus ruber Phoenicopterus minor Bradornis infuscatus Stenostira scita Sigelus silens Bradornis mariquensis Bradornis pallidus	15.45 22.76 6.07 1.66 0.41 0.41 0.69 15.72 47.72
Species Firefinch, Red-billed Fiscal, Common (Southern) Fish-eagle, African Flamingo, Greater Flamingo, Lesser Flycatcher, Chat Flycatcher, Fairy Flycatcher, Fiscal Flycatcher, Marico Flycatcher, Pale Flycatcher, Southern Black	Lagonosticta senegala Lanius collaris Haliaeetus vocifer Phoenicopterus ruber Phoenicopterus minor Bradornis infuscatus Stenostira scita Sigelus silens Bradornis mariquensis Bradornis pallidus Melaenornis pammelaina	15.45 22.76 6.07 1.66 0.41 0.41 0.69 15.72 47.72 0.14 5.79
Species Firefinch, Red-billed Fiscal, Common (Southern) Fish-eagle, African Flamingo, Greater Flamingo, Lesser Flycatcher, Chat Flycatcher, Fairy Flycatcher, Fiscal Flycatcher, Marico Flycatcher, Pale Flycatcher, Southern Black Flycatcher, Spotted	Lagonosticta senegala Lanius collaris Haliaeetus vocifer Phoenicopterus ruber Phoenicopterus minor Bradornis infuscatus Stenostira scita Sigelus silens Bradornis mariquensis Bradornis pallidus Melaenornis pammelaina Muscicapa striata	15.45 22.76 6.07 1.66 0.41 0.41 0.69 15.72 47.72 0.14 5.79 25.79
Species Firefinch, Red-billed Fiscal, Common (Southern) Fish-eagle, African Flamingo, Greater Flamingo, Lesser Flycatcher, Chat Flycatcher, Fairy Flycatcher, Fiscal Flycatcher, Marico Flycatcher, Pale Flycatcher, Southern Black Flycatcher, Spotted Francolin, Coqui	Lagonosticta senegala Lanius collaris Haliaeetus vocifer Phoenicopterus ruber Phoenicopterus minor Bradornis infuscatus Stenostira scita Sigelus silens Bradornis mariquensis Bradornis pallidus Melaenornis pammelaina Muscicapa striata Peliperdix coqui	15.45 22.76 6.07 1.66 0.41 0.41 0.69 15.72 47.72 0.14 5.79 25.79 5.52
Species Firefinch, Red-billed Fiscal, Common (Southern) Fish-eagle, African Flamingo, Greater Flamingo, Lesser Flycatcher, Chat Flycatcher, Fairy Flycatcher, Fiscal Flycatcher, Marico Flycatcher, Pale Flycatcher, Southern Black Flycatcher, Spotted Francolin, Coqui Francolin, Crested	Lagonosticta senegala Lanius collaris Haliaeetus vocifer Phoenicopterus ruber Phoenicopterus minor Bradornis infuscatus Stenostira scita Sigelus silens Bradornis mariquensis Bradornis pallidus Melaenornis pammelaina Muscicapa striata Peliperdix coqui Dendroperdix sephaena	15.45 22.76 6.07 1.66 0.41 0.41 0.69 15.72 47.72 0.14 5.79 25.79 5.52 49.24
Species Firefinch, Red-billed Fiscal, Common (Southern) Fish-eagle, African Flamingo, Greater Flamingo, Lesser Flycatcher, Chat Flycatcher, Fairy Flycatcher, Fiscal Flycatcher, Marico Flycatcher, Pale Flycatcher, Southern Black Flycatcher, Spotted Francolin, Coqui Francolin, Crested Francolin, Orange River	Lagonosticta senegala Lanius collaris Haliaeetus vocifer Phoenicopterus ruber Phoenicopterus minor Bradornis infuscatus Stenostira scita Sigelus silens Bradornis mariquensis Bradornis pallidus Melaenornis pammelaina Muscicapa striata Peliperdix coqui Dendroperdix sephaena Scleroptila levaillantoides	15.45 22.76 6.07 1.66 0.41 0.41 0.69 15.72 47.72 0.14 5.79 25.79 5.52 49.24 2.90
Species Firefinch, Red-billed Fiscal, Common (Southern) Fish-eagle, African Flamingo, Greater Flamingo, Lesser Flycatcher, Chat Flycatcher, Fairy Flycatcher, Fiscal Flycatcher, Marico Flycatcher, Pale Flycatcher, Southern Black Flycatcher, Spotted Francolin, Coqui Francolin, Crested Francolin, Orange River Go-away-bird, Grey	Lagonosticta senegala Lanius collaris Haliaeetus vocifer Phoenicopterus ruber Phoenicopterus minor Bradornis infuscatus Stenostira scita Sigelus silens Bradornis mariquensis Bradornis pallidus Melaenornis pammelaina Muscicapa striata Peliperdix coqui Dendroperdix sephaena Scleroptila levaillantoides Corythaixoides concolor	15.45 22.76 6.07 1.66 0.41 0.41 0.69 15.72 47.72 0.14 5.79 25.79 5.52 49.24 2.90 73.10
Species Firefinch, Red-billed Fiscal, Common (Southern) Fish-eagle, African Flamingo, Greater Flamingo, Lesser Flycatcher, Chat Flycatcher, Fairy Flycatcher, Fiscal Flycatcher, Marico Flycatcher, Pale Flycatcher, Southern Black Flycatcher, Spotted Francolin, Coqui Francolin, Crested Francolin, Orange River Go-away-bird, Grey Goose, Egyptian	Lagonosticta senegala Lanius collaris Haliaeetus vocifer Phoenicopterus ruber Phoenicopterus minor Bradornis infuscatus Stenostira scita Sigelus silens Bradornis mariquensis Bradornis pallidus Melaenornis pammelaina Muscicapa striata Peliperdix coqui Dendroperdix sephaena Scleroptila levaillantoides Corythaixoides concolor Alopochen aegyptiacus	15.45 22.76 6.07 1.66 0.41 0.41 0.69 15.72 47.72 0.14 5.79 25.79 5.52 49.24 2.90 73.10 41.93
Species Firefinch, Red-billed Fiscal, Common (Southern) Fish-eagle, African Flamingo, Greater Flamingo, Lesser Flycatcher, Chat Flycatcher, Fairy Flycatcher, Fiscal Flycatcher, Marico Flycatcher, Pale Flycatcher, Southern Black Flycatcher, Spotted Francolin, Coqui Francolin, Crested Francolin, Orange River Go-away-bird, Grey Goose, Egyptian Goose, Spur-winged	Lagonosticta senegala Lanius collaris Haliaeetus vocifer Phoenicopterus ruber Phoenicopterus minor Bradornis infuscatus Stenostira scita Sigelus silens Bradornis mariquensis Bradornis pallidus Melaenornis pammelaina Muscicapa striata Peliperdix coqui Dendroperdix sephaena Scleroptila levaillantoides Corythaixoides concolor Alopochen aegyptiacus Plectropterus gambensis	15.45 22.76 6.07 1.66 0.41 0.41 0.69 15.72 47.72 0.14 5.79 25.79 5.52 49.24 2.90 73.10 41.93 19.03
Species Firefinch, Red-billed Fiscal, Common (Southern) Fish-eagle, African Flamingo, Greater Flamingo, Lesser Flycatcher, Chat Flycatcher, Fairy Flycatcher, Fiscal Flycatcher, Marico Flycatcher, Pale Flycatcher, Southern Black Flycatcher, Spotted Francolin, Coqui Francolin, Crested Francolin, Orange River Go-away-bird, Grey Goose, Egyptian Goose, Spur-winged Goshawk, Gabar	Lagonosticta senegala Lanius collaris Haliaeetus vocifer Phoenicopterus ruber Phoenicopterus minor Bradornis infuscatus Stenostira scita Sigelus silens Bradornis mariquensis Bradornis pallidus Melaenornis pammelaina Muscicapa striata Peliperdix coqui Dendroperdix sephaena Scleroptila levaillantoides Corythaixoides concolor Alopochen aegyptiacus Plectropterus gambensis Melierax gabar	15.45 22.76 6.07 1.66 0.41 0.41 0.69 15.72 47.72 0.14 5.79 25.79 5.52 49.24 2.90 73.10 41.93 19.03 18.48
Species Firefinch, Red-billed Fiscal, Common (Southern) Fish-eagle, African Flamingo, Greater Flamingo, Lesser Flycatcher, Chat Flycatcher, Fairy Flycatcher, Fiscal Flycatcher, Marico Flycatcher, Pale Flycatcher, Southern Black Flycatcher, Southern Black Francolin, Coqui Francolin, Crested Francolin, Orange River Go-away-bird, Grey Goose, Egyptian Goose, Spur-winged Goshawk, Gabar Goshawk, Southern Pale Chanting	Lagonosticta senegala Lanius collaris Haliaeetus vocifer Phoenicopterus ruber Phoenicopterus minor Bradornis infuscatus Stenostira scita Sigelus silens Bradornis mariquensis Bradornis pallidus Melaenornis pammelaina Muscicapa striata Peliperdix coqui Dendroperdix sephaena Scleroptila levaillantoides Corythaixoides concolor Alopochen aegyptiacus Plectropterus gambensis Melierax gabar Melierax canorus	15.45 22.76 6.07 1.66 0.41 0.41 0.69 15.72 47.72 0.14 5.79 25.79 5.52 49.24 2.90 73.10 41.93 19.03 18.48 22.62
Species Firefinch, Red-billed Fiscal, Common (Southern) Fish-eagle, African Flamingo, Greater Flamingo, Lesser Flycatcher, Chat Flycatcher, Fairy Flycatcher, Fiscal Flycatcher, Marico Flycatcher, Pale Flycatcher, Southern Black Flycatcher, Southern Black Francolin, Coqui Francolin, Crested Francolin, Orange River Go-away-bird, Grey Goose, Egyptian Goose, Spur-winged Goshawk, Gabar Goshawk, Southern Pale Chanting Grebe, Black-necked	Lagonosticta senegala Lanius collaris Haliaeetus vocifer Phoenicopterus ruber Phoenicopterus minor Bradornis infuscatus Stenostira scita Sigelus silens Bradornis mariquensis Bradornis pallidus Melaenornis pammelaina Muscicapa striata Peliperdix coqui Dendroperdix sephaena Scleroptila levaillantoides Corythaixoides concolor Alopochen aegyptiacus Plectropterus gambensis Melierax gabar Melierax canorus Podiceps nigricollis	15.45 22.76 6.07 1.66 0.41 0.41 0.69 15.72 47.72 0.14 5.79 25.79 5.52 49.24 2.90 73.10 41.93 19.03 18.48 22.62 0.14
Species Firefinch, Red-billed Fiscal, Common (Southern) Fish-eagle, African Flamingo, Greater Flamingo, Lesser Flycatcher, Chat Flycatcher, Fairy Flycatcher, Fiscal Flycatcher, Marico Flycatcher, Pale Flycatcher, Southern Black Flycatcher, Southern Black Flycatcher, Spotted Francolin, Coqui Francolin, Crested Francolin, Orange River Go-away-bird, Grey Goose, Egyptian Goose, Spur-winged Goshawk, Gabar Goshawk, Southern Pale Chanting Grebe, Black-necked Grebe, Great Crested	Lagonosticta senegala Lanius collaris Haliaeetus vocifer Phoenicopterus ruber Phoenicopterus minor Bradornis infuscatus Stenostira scita Sigelus silens Bradornis mariquensis Bradornis pallidus Melaenornis pammelaina Muscicapa striata Peliperdix coqui Dendroperdix sephaena Scleroptila levaillantoides Corythaixoides concolor Alopochen aegyptiacus Plectropterus gambensis Melierax gabar Melierax canorus Podiceps rigicollis Podiceps cristatus	15.45 22.76 6.07 1.66 0.41 0.41 0.69 15.72 47.72 0.14 5.79 25.79 5.52 49.24 2.90 73.10 41.93 19.03 18.48 22.62 0.14 1.10
Species Firefinch, Red-billed Fiscal, Common (Southern) Fish-eagle, African Flamingo, Greater Flamingo, Lesser Flycatcher, Chat Flycatcher, Fairy Flycatcher, Fiscal Flycatcher, Marico Flycatcher, Southern Black Flycatcher, Southern Black Flycatcher, Spotted Francolin, Coqui Francolin, Crested Francolin, Orange River Go-away-bird, Grey Goose, Egyptian Goose, Spur-winged Goshawk, Gabar Goshawk, Southern Pale Chanting Grebe, Black-necked Grebe, Little	Lagonosticta senegala Lanius collaris Haliaeetus vocifer Phoenicopterus ruber Phoenicopterus minor Bradornis infuscatus Stenostira scita Sigelus silens Bradornis mariquensis Bradornis pallidus Melaenornis pammelaina Muscicapa striata Peliperdix coqui Dendroperdix sephaena Scleroptila levaillantoides Corythaixoides concolor Alopochen aegyptiacus Plectropterus gambensis Melierax gabar Melierax canorus Podiceps nigricollis Podiceps cristatus Tachybaptus ruficollis	15.45 22.76 6.07 1.66 0.41 0.41 0.69 15.72 47.72 0.14 5.79 25.79 5.52 49.24 2.90 73.10 41.93 19.03 18.48 22.62 0.14 1.10
Species Firefinch, Red-billed Fiscal, Common (Southern) Fish-eagle, African Flamingo, Greater Flamingo, Lesser Flycatcher, Chat Flycatcher, Fairy Flycatcher, Fiscal Flycatcher, Marico Flycatcher, Pale Flycatcher, Southern Black Flycatcher, Spotted Francolin, Coqui Francolin, Crested Francolin, Orange River Go-away-bird, Grey Goose, Egyptian Goose, Spur-winged Goshawk, Gabar Goshawk, Southern Pale Chanting Grebe, Black-necked Grebe, Little Greenbul, Yellow-bellied	Lagonosticta senegala Lanius collaris Haliaeetus vocifer Phoenicopterus ruber Phoenicopterus minor Bradornis infuscatus Stenostira scita Sigelus silens Bradornis mariquensis Bradornis pallidus Melaenornis pammelaina Muscicapa striata Peliperdix coqui Dendroperdix sephaena Scleroptila levaillantoides Corythaixoides concolor Alopochen aegyptiacus Plectropterus gambensis Melierax gabar Melierax canorus Podiceps nigricollis Podiceps cristatus Tachybaptus ruficollis Chlorocichla flaviventris	15.45 22.76 6.07 1.66 0.41 0.41 0.69 15.72 47.72 0.14 5.79 25.79 5.52 49.24 2.90 73.10 41.93 19.03 18.48 22.62 0.14 1.10 12.97 0.28
Species Firefinch, Red-billed Fiscal, Common (Southern) Fish-eagle, African Flamingo, Greater Flamingo, Lesser Flycatcher, Chat Flycatcher, Fairy Flycatcher, Fiscal Flycatcher, Marico Flycatcher, Pale Flycatcher, Southern Black Flycatcher, Spotted Francolin, Coqui Francolin, Crested Francolin, Orange River Go-away-bird, Grey Goose, Egyptian Goose, Spur-winged Goshawk, Gabar Goshawk, Southern Pale Chanting Grebe, Black-necked Grebe, Little Greenbul, Yellow-bellied Green-pigeon, African	Lagonosticta senegala Lanius collaris Haliaeetus vocifer Phoenicopterus ruber Phoenicopterus minor Bradornis infuscatus Stenostira scita Sigelus silens Bradornis mariquensis Bradornis pallidus Melaenornis pammelaina Muscicapa striata Peliperdix coqui Dendroperdix sephaena Scleroptila levaillantoides Corythaixoides concolor Alopochen aegyptiacus Plectropterus gambensis Melierax gabar Melierax canorus Podiceps nigricollis Podiceps cristatus Tachybaptus ruficollis Chlorocichla flaviventris Treron calvus	15.45 22.76 6.07 1.66 0.41 0.41 0.69 15.72 47.72 0.14 5.79 25.79 5.52 49.24 2.90 73.10 41.93 19.03 18.48 22.62 0.14 1.10 12.97 0.28 3.59
Species Firefinch, Red-billed Fiscal, Common (Southern) Fish-eagle, African Flamingo, Greater Flamingo, Lesser Flycatcher, Chat Flycatcher, Fairy Flycatcher, Fiscal Flycatcher, Marico Flycatcher, Pale Flycatcher, Southern Black Flycatcher, Spotted Francolin, Coqui Francolin, Crested Francolin, Orange River Go-away-bird, Grey Goose, Egyptian Goose, Spur-winged Goshawk, Gabar Goshawk, Southern Pale Chanting Grebe, Black-necked Grebe, Little Greenbul, Yellow-bellied	Lagonosticta senegala Lanius collaris Haliaeetus vocifer Phoenicopterus ruber Phoenicopterus minor Bradornis infuscatus Stenostira scita Sigelus silens Bradornis mariquensis Bradornis pallidus Melaenornis pammelaina Muscicapa striata Peliperdix coqui Dendroperdix sephaena Scleroptila levaillantoides Corythaixoides concolor Alopochen aegyptiacus Plectropterus gambensis Melierax gabar Melierax canorus Podiceps nigricollis Podiceps cristatus Tachybaptus ruficollis Chlorocichla flaviventris	15.45 22.76 6.07 1.66 0.41 0.41 0.69 15.72 47.72 0.14 5.79 25.79 5.52 49.24 2.90 73.10 41.93 19.03 18.48 22.62 0.14 1.10 12.97 0.28

Cuincafoul Halmatad	Numida meleagris	66.62
Guineafowl, Helmeted Gull, Grey-headed	Larus cirrocephalus	0.28
Hamerkop, Hamerkop	Scopus umbretta	4.97
Harrier, Pallid	Circus macrourus	0.41
Harrier-Hawk, African	Polyboroides typus	1.24
Hawk-eagle, African	Aquila spilogaster	5.66
Helmet-shrike, White-crested	Prionops plumatus	1.79
Heron, Black	Egretta ardesiaca	0.69
Heron, Black-headed	Ardea melanocephala	9.79
Heron, Goliath	Ardea goliath	0.55
Heron, Green-backed	Butorides striata	0.83
Heron, Grey	Ardea cinerea	13.79
Heron, Purple	Ardea purpurea	0.83
Heron, Squacco	Ardeola ralloides	1.93
Hobby, Eurasian	Falco subbuteo	1.24
Honeybird, Brown-backed	Prodotiscus regulus	0.14
Honey-buzzard, European	Pernis apivorus	0.55
Honeyguide, Greater	Indicator indicator	4.55
Honeyguide, Lesser	Indicator minor	6.90
Hoopoe, African	Upupa africana	41.24
Hornbill, African Grey	Tockus nasutus	44.83
Hornbill, Red-billed	Tockus erythrorhynchus	34.34
Hornbill, Southern Yellow-billed	Tockus leucomelas	60.97
House-martin, Common	Delichon urbicum	4.83
Ibis, African Sacred	Threskiornis aethiopicus	4.41
Ibis, Glossy	Plegadis falcinellus	1.79
Ibis, Hadeda	Bostrychia hagedash	28.28
Indigobird, Dusky	Vidua funerea	0.28
Indigobird, Purple	Vidua purpurascens	0.55
Indigobird, Village	Vidua chalybeata	1.79
Jacana, African	Actophilornis africanus	1.93
		Reporting
Species	Taxonomic name	rate
Kestrel, Greater	Falco rupicoloides	5.93
Kestrel, Lesser	Falco naumanni	2.21
Kestrel, Rock	Falco rupicolus	2.07
Kingfisher, Brown-hooded	Halcyon albiventris	11.03
Kingfisher, Giant	Megaceryle maximus	0.83
Kingfisher, Grey-headed	Halcyon leucocephala	0.28
Kingfisher, Half-collared	Alcedo semitorquata	0.14
Kingfisher, Malachite	Alcedo cristata	0.55
Kingfisher, Pied	Ceryle rudis	3.31
Kingfisher, Striped	Halcyon chelicuti	1.79
Kingfisher, Woodland	Halcyon senegalensis	4.83
Kite, Black	Milvus migrans	0.97
Kite, Black-shouldered	Elanus caeruleus	33.38
Kite, Yellow-billed	Milvus aegyptius	15.86
Korhaan, Northern Black	Afrotis afraoides	18.21
Korhaan, Red-crested	Lophotis ruficrista	36.83
Korhaan, Southern Black	Afrotis afra	0.41
Korhaan, White-bellied	Eupodotis senegalensis	0.14
Lapwing, African Wattled	Vanellus senegallus	3.03
Lapwing, Blacksmith	Vanellus armatus	59.86
Lapwing, Crowned	Vanellus coronatus	48.28
Lark, Dusky	Pinarocorys nigricans	0.41
		2
Lark, Eastern Clapper	Mirafra fasciolata	6.48
Lark, Fawn-coloured	Mirafra fasciolata Calendulauda africanoides	2.76
• •	Mirafra fasciolata	

Lark, Pink-billed	Spizocorys conirostris	0.14
Lark, Red-capped	Calandrella cinerea	1.79
Lark, Rufous-naped	Mirafra africana	22.62
Lark, Sabota	Calendulauda sabota	38.76
Lark, Short-clawed	Certhilauda chuana	6.07
Lark, Spike-heeled	Chersomanes albofasciata	4.83
Longclaw, Cape	Macronyx capensis	3.45
Mannikin, Bronze	Spermestes cucullatus	0.41
Martin, Banded	Riparia cincta	4.55
Martin, Barraga Martin, Brown-throated	Riparia paludicola	2.21
Martin, Rock	Hirundo fuligula	2.62
Martin, Sand	Riparia riparia	0.28
Masked-weaver, Lesser	Ploceus intermedius	2.62
Masked-weaver, Southern	Ploceus velatus	49.24
Moorhen, Common	Gallinula chloropus	8.28
Moorhen, Lesser	Gallinula angulata	0.14
Mousebird, Red-faced	Urocolius indicus	50.48
Mousebird, Speckled	Colius striatus	8.83
Mousebird, White-backed	Colius colius	11.72
Myna, Common	Acridotheres tristis	27.17
Neddicky, Neddicky	Cisticola fulvicapilla	30.07
Night-Heron, Black-crowned	Nycticorax nycticorax	1.52
Nightjar, European	Caprimulgus europaeus	0.83
Nightjar, Fiery-necked	Caprimulgus pectoralis	6.90
Nightjar, Freckled	Caprimulgus tristigma	2.48
Nightjar, Rufous-cheeked	Caprimulgus rufigena	9.93
Nightjar, Square-tailed	Caprimulgus fossii	0.69
Olive-pigeon, African	Columba arquatrix	0.83
Openbill, African	Anastomus lamelligerus	0.14
Oriole, Black-headed	Oriolus larvatus	27.03
•	Oriolus oriolus	0.28
Oriole, Eurasian Golden	Oriolus oriolus Pandion haliaetus	0.28 0.14
Oriole, Eurasian Golden Osprey, Osprey	Pandion haliaetus	0.14 Reporting
Oriole, Eurasian Golden Osprey, Osprey Species	Pandion haliaetus  Taxonomic name	0.14  Reporting rate
Oriole, Eurasian Golden Osprey, Osprey  Species Ostrich, Common	Pandion haliaetus  Taxonomic name  Struthio camelus	0.14 Reporting rate 21.38
Oriole, Eurasian Golden Osprey, Osprey  Species Ostrich, Common Owl, Barn	Pandion haliaetus  Taxonomic name  Struthio camelus  Tyto alba	0.14  Reporting rate  21.38  9.10
Oriole, Eurasian Golden Osprey, Osprey  Species Ostrich, Common Owl, Barn Owl, Marsh	Pandion haliaetus  Taxonomic name  Struthio camelus  Tyto alba  Asio capensis	0.14  Reporting rate  21.38  9.10  4.00
Oriole, Eurasian Golden Osprey, Osprey  Species Ostrich, Common Owl, Barn Owl, Marsh Owlet, Pearl-spotted	Pandion haliaetus  Taxonomic name  Struthio camelus  Tyto alba  Asio capensis  Glaucidium perlatum	0.14  Reporting rate  21.38  9.10  4.00  19.17
Oriole, Eurasian Golden Osprey, Osprey  Species Ostrich, Common Owl, Barn Owl, Marsh Owlet, Pearl-spotted Oxpecker, Red-billed	Pandion haliaetus  Taxonomic name Struthio camelus Tyto alba Asio capensis Glaucidium perlatum Buphagus erythrorhynchus	0.14  Reporting rate  21.38  9.10  4.00  19.17  44.00
Oriole, Eurasian Golden Osprey, Osprey  Species Ostrich, Common Owl, Barn Owl, Marsh Owlet, Pearl-spotted Oxpecker, Red-billed Painted-snipe, Greater	Pandion haliaetus  Taxonomic name Struthio camelus Tyto alba Asio capensis Glaucidium perlatum Buphagus erythrorhynchus Rostratula benghalensis	0.14  Reporting rate  21.38  9.10  4.00  19.17  44.00  0.28
Oriole, Eurasian Golden Osprey, Osprey  Species Ostrich, Common Owl, Barn Owl, Marsh Owlet, Pearl-spotted Oxpecker, Red-billed Painted-snipe, Greater Palm-swift, African	Pandion haliaetus  Taxonomic name Struthio camelus Tyto alba Asio capensis Glaucidium perlatum Buphagus erythrorhynchus Rostratula benghalensis Cypsiurus parvus	0.14  Reporting rate  21.38  9.10  4.00  19.17  44.00  0.28  15.72
Oriole, Eurasian Golden Osprey, Osprey  Species Ostrich, Common Owl, Barn Owl, Marsh Owlet, Pearl-spotted Oxpecker, Red-billed Painted-snipe, Greater Palm-swift, African Paradise-flycatcher, African	Pandion haliaetus  Taxonomic name Struthio camelus Tyto alba Asio capensis Glaucidium perlatum Buphagus erythrorhynchus Rostratula benghalensis Cypsiurus parvus Terpsiphone viridis	0.14  Reporting rate  21.38  9.10  4.00  19.17  44.00  0.28  15.72  8.55
Oriole, Eurasian Golden Osprey, Osprey  Species Ostrich, Common Owl, Barn Owl, Marsh Owlet, Pearl-spotted Oxpecker, Red-billed Painted-snipe, Greater Palm-swift, African Paradise-flycatcher, African Paradise-whydah, Long-tailed	Pandion haliaetus  Taxonomic name  Struthio camelus  Tyto alba  Asio capensis  Glaucidium perlatum  Buphagus erythrorhynchus  Rostratula benghalensis  Cypsiurus parvus  Terpsiphone viridis  Vidua paradisaea	0.14  Reporting rate  21.38  9.10  4.00  19.17  44.00  0.28  15.72  8.55  24.00
Oriole, Eurasian Golden Osprey, Osprey  Species Ostrich, Common Owl, Barn Owl, Marsh Owlet, Pearl-spotted Oxpecker, Red-billed Painted-snipe, Greater Palm-swift, African Paradise-flycatcher, African Paradise-whydah, Long-tailed Parrot, Meyer's	Pandion haliaetus  Taxonomic name  Struthio camelus  Tyto alba  Asio capensis  Glaucidium perlatum  Buphagus erythrorhynchus  Rostratula benghalensis  Cypsiurus parvus  Terpsiphone viridis  Vidua paradisaea  Poicephalus meyeri	0.14  Reporting rate  21.38  9.10  4.00  19.17  44.00  0.28  15.72  8.55  24.00  3.45
Oriole, Eurasian Golden Osprey, Osprey  Species Ostrich, Common Owl, Barn Owl, Marsh Owlet, Pearl-spotted Oxpecker, Red-billed Painted-snipe, Greater Palm-swift, African Paradise-flycatcher, African Paradise-whydah, Long-tailed Parrot, Meyer's Pelican, Pink-backed	Pandion haliaetus  Taxonomic name Struthio camelus Tyto alba Asio capensis Glaucidium perlatum Buphagus erythrorhynchus Rostratula benghalensis Cypsiurus parvus Terpsiphone viridis Vidua paradisaea Poicephalus meyeri Pelecanus rufescens	0.14  Reporting rate  21.38  9.10  4.00  19.17  44.00  0.28  15.72  8.55  24.00  3.45  0.14
Oriole, Eurasian Golden Osprey, Osprey  Species Ostrich, Common Owl, Barn Owl, Marsh Owlet, Pearl-spotted Oxpecker, Red-billed Painted-snipe, Greater Palm-swift, African Paradise-flycatcher, African Paradise-whydah, Long-tailed Parrot, Meyer's Pelican, Pink-backed Penduline-tit, Cape	Pandion haliaetus  Taxonomic name Struthio camelus Tyto alba Asio capensis Glaucidium perlatum Buphagus erythrorhynchus Rostratula benghalensis Cypsiurus parvus Terpsiphone viridis Vidua paradisaea Poicephalus meyeri Pelecanus rufescens Anthoscopus minutus	0.14  Reporting rate  21.38  9.10  4.00  19.17  44.00  0.28  15.72  8.55  24.00  3.45  0.14  4.00
Oriole, Eurasian Golden Osprey, Osprey  Species Ostrich, Common Owl, Barn Owl, Marsh Owlet, Pearl-spotted Oxpecker, Red-billed Painted-snipe, Greater Palm-swift, African Paradise-flycatcher, African Paradise-whydah, Long-tailed Parrot, Meyer's Pelican, Pink-backed Penduline-tit, Cape Petronia, Yellow-throated	Pandion haliaetus  Taxonomic name Struthio camelus Tyto alba Asio capensis Glaucidium perlatum Buphagus erythrorhynchus Rostratula benghalensis Cypsiurus parvus Terpsiphone viridis Vidua paradisaea Poicephalus meyeri Pelecanus rufescens Anthoscopus minutus Petronia superciliaris	0.14  Reporting rate  21.38  9.10  4.00  19.17  44.00  0.28  15.72  8.55  24.00  3.45  0.14  4.00  6.07
Oriole, Eurasian Golden Osprey, Osprey  Species Ostrich, Common Owl, Barn Owl, Marsh Owlet, Pearl-spotted Oxpecker, Red-billed Painted-snipe, Greater Palm-swift, African Paradise-flycatcher, African Paradise-whydah, Long-tailed Parrot, Meyer's Pelican, Pink-backed Penduline-tit, Cape Petronia, Yellow-throated Pigeon, Speckled	Pandion haliaetus  Taxonomic name Struthio camelus Tyto alba Asio capensis Glaucidium perlatum Buphagus erythrorhynchus Rostratula benghalensis Cypsiurus parvus Terpsiphone viridis Vidua paradisaea Poicephalus meyeri Pelecanus rufescens Anthoscopus minutus Petronia superciliaris Columba guinea	0.14  Reporting rate  21.38  9.10  4.00  19.17  44.00  0.28  15.72  8.55  24.00  3.45  0.14  4.00  6.07  42.76
Oriole, Eurasian Golden Osprey, Osprey  Species Ostrich, Common Owl, Barn Owl, Marsh Owlet, Pearl-spotted Oxpecker, Red-billed Painted-snipe, Greater Palm-swift, African Paradise-flycatcher, African Paradise-whydah, Long-tailed Parrot, Meyer's Pelican, Pink-backed Penduline-tit, Cape Petronia, Yellow-throated Pigeon, Speckled Pipit, African	Pandion haliaetus  Taxonomic name  Struthio camelus  Tyto alba  Asio capensis  Glaucidium perlatum  Buphagus erythrorhynchus  Rostratula benghalensis  Cypsiurus parvus  Terpsiphone viridis  Vidua paradisaea  Poicephalus meyeri  Pelecanus rufescens  Anthoscopus minutus  Petronia superciliaris  Columba guinea  Anthus cinnamomeus	0.14  Reporting rate  21.38  9.10  4.00  19.17  44.00  0.28  15.72  8.55  24.00  3.45  0.14  4.00  6.07  42.76  19.03
Oriole, Eurasian Golden Osprey, Osprey  Species Ostrich, Common Owl, Barn Owl, Marsh Owlet, Pearl-spotted Oxpecker, Red-billed Painted-snipe, Greater Palm-swift, African Paradise-flycatcher, African Paradise-whydah, Long-tailed Parrot, Meyer's Pelican, Pink-backed Penduline-tit, Cape Petronia, Yellow-throated Pigeon, Speckled Pipit, African Pipit, Buffy	Pandion haliaetus  Taxonomic name  Struthio camelus  Tyto alba  Asio capensis  Glaucidium perlatum  Buphagus erythrorhynchus  Rostratula benghalensis  Cypsiurus parvus  Terpsiphone viridis  Vidua paradisaea  Poicephalus meyeri  Pelecanus rufescens  Anthoscopus minutus  Petronia superciliaris  Columba guinea  Anthus cinnamomeus  Anthus vaalensis	0.14  Reporting rate  21.38  9.10  4.00  19.17  44.00  0.28  15.72  8.55  24.00  3.45  0.14  4.00  6.07  42.76  19.03  6.48
Oriole, Eurasian Golden Osprey, Osprey  Species Ostrich, Common Owl, Barn Owl, Marsh Owlet, Pearl-spotted Oxpecker, Red-billed Painted-snipe, Greater Palm-swift, African Paradise-flycatcher, African Paradise-whydah, Long-tailed Parrot, Meyer's Pelican, Pink-backed Penduline-tit, Cape Petronia, Yellow-throated Pigeon, Speckled Pipit, African Pipit, Buffy Pipit, Bushveld	Pandion haliaetus  Taxonomic name  Struthio camelus  Tyto alba  Asio capensis  Glaucidium perlatum  Buphagus erythrorhynchus  Rostratula benghalensis  Cypsiurus parvus  Terpsiphone viridis  Vidua paradisaea  Poicephalus meyeri  Pelecanus rufescens  Anthoscopus minutus  Petronia superciliaris  Columba guinea  Anthus cinnamomeus  Anthus caffer	0.14  Reporting rate  21.38  9.10  4.00  19.17  44.00  0.28  15.72  8.55  24.00  3.45  0.14  4.00  6.07  42.76  19.03  6.48  0.55
Oriole, Eurasian Golden Osprey, Osprey  Species Ostrich, Common Owl, Barn Owl, Marsh Owlet, Pearl-spotted Oxpecker, Red-billed Painted-snipe, Greater Palm-swift, African Paradise-flycatcher, African Paradise-whydah, Long-tailed Parrot, Meyer's Pelican, Pink-backed Penduline-tit, Cape Petronia, Yellow-throated Pigeon, Speckled Pipit, African Pipit, Buffy Pipit, Bushveld Pipit, Long-billed	Pandion haliaetus  Taxonomic name  Struthio camelus  Tyto alba  Asio capensis  Glaucidium perlatum  Buphagus erythrorhynchus  Rostratula benghalensis  Cypsiurus parvus  Terpsiphone viridis  Vidua paradisaea  Poicephalus meyeri  Pelecanus rufescens  Anthoscopus minutus  Petronia superciliaris  Columba guinea  Anthus cinnamomeus  Anthus caffer  Anthus similis	0.14  Reporting rate  21.38  9.10  4.00  19.17  44.00  0.28  15.72  8.55  24.00  3.45  0.14  4.00  6.07  42.76  19.03  6.48  0.55  0.28
Oriole, Eurasian Golden Osprey, Osprey  Species Ostrich, Common Owl, Barn Owl, Marsh Owlet, Pearl-spotted Oxpecker, Red-billed Painted-snipe, Greater Palm-swift, African Paradise-flycatcher, African Paradise-whydah, Long-tailed Parrot, Meyer's Pelican, Pink-backed Penduline-tit, Cape Petronia, Yellow-throated Pigeon, Speckled Pipit, African Pipit, Buffy Pipit, Bushveld Pipit, Long-billed Pipit, Plain-backed	Pandion haliaetus  Taxonomic name  Struthio camelus  Tyto alba  Asio capensis  Glaucidium perlatum  Buphagus erythrorhynchus  Rostratula benghalensis  Cypsiurus parvus  Terpsiphone viridis  Vidua paradisaea  Poicephalus meyeri  Pelecanus rufescens  Anthoscopus minutus  Petronia superciliaris  Columba guinea  Anthus cinnamomeus  Anthus caffer  Anthus similis  Anthus leucophrys	0.14  Reporting rate  21.38  9.10  4.00  19.17  44.00  0.28  15.72  8.55  24.00  3.45  0.14  4.00  6.07  42.76  19.03  6.48  0.55  0.28  4.41
Oriole, Eurasian Golden Osprey, Osprey  Species Ostrich, Common Owl, Barn Owl, Marsh Owlet, Pearl-spotted Oxpecker, Red-billed Painted-snipe, Greater Palm-swift, African Paradise-flycatcher, African Paradise-whydah, Long-tailed Parrot, Meyer's Pelican, Pink-backed Penduline-tit, Cape Petronia, Yellow-throated Pigeon, Speckled Pipit, African Pipit, Buffy Pipit, Bushveld Pipit, Long-billed Pipit, Striped	Pandion haliaetus  Taxonomic name Struthio camelus Tyto alba Asio capensis Glaucidium perlatum Buphagus erythrorhynchus Rostratula benghalensis Cypsiurus parvus Terpsiphone viridis Vidua paradisaea Poicephalus meyeri Pelecanus rufescens Anthoscopus minutus Petronia superciliaris Columba guinea Anthus cinnamomeus Anthus vaalensis Anthus similis Anthus leucophrys Anthus lineiventris	0.14  Reporting rate  21.38  9.10  4.00  19.17  44.00  0.28  15.72  8.55  24.00  3.45  0.14  4.00  6.07  42.76  19.03  6.48  0.55  0.28  4.41  0.55
Oriole, Eurasian Golden Osprey, Osprey  Species Ostrich, Common Owl, Barn Owl, Marsh Owlet, Pearl-spotted Oxpecker, Red-billed Painted-snipe, Greater Palm-swift, African Paradise-flycatcher, African Paradise-whydah, Long-tailed Parrot, Meyer's Pelican, Pink-backed Penduline-tit, Cape Petronia, Yellow-throated Pigeon, Speckled Pipit, African Pipit, Buffy Pipit, Bushveld Pipit, Long-billed Pipit, Plain-backed Pipit, Striped Plover, Common Ringed	Pandion haliaetus  Taxonomic name Struthio camelus Tyto alba Asio capensis Glaucidium perlatum Buphagus erythrorhynchus Rostratula benghalensis Cypsiurus parvus Terpsiphone viridis Vidua paradisaea Poicephalus meyeri Pelecanus rufescens Anthoscopus minutus Petronia superciliaris Columba guinea Anthus cinnamomeus Anthus vaalensis Anthus similis Anthus leucophrys Anthus lineiventris Charadrius hiaticula	0.14  Reporting rate  21.38  9.10  4.00  19.17  44.00  0.28  15.72  8.55  24.00  3.45  0.14  4.00  6.07  42.76  19.03  6.48  0.55  0.28  4.41  0.55  0.41
Oriole, Eurasian Golden Osprey, Osprey  Species Ostrich, Common Owl, Barn Owl, Marsh Owlet, Pearl-spotted Oxpecker, Red-billed Painted-snipe, Greater Palm-swift, African Paradise-flycatcher, African Paradise-whydah, Long-tailed Parrot, Meyer's Pelican, Pink-backed Penduline-tit, Cape Petronia, Yellow-throated Pigeon, Speckled Pipit, African Pipit, Buffy Pipit, Bushveld Pipit, Long-billed Pipit, Striped Plover, Common Ringed Plover, Grey	Pandion haliaetus  Taxonomic name Struthio camelus Tyto alba Asio capensis Glaucidium perlatum Buphagus erythrorhynchus Rostratula benghalensis Cypsiurus parvus Terpsiphone viridis Vidua paradisaea Poicephalus meyeri Pelecanus rufescens Anthoscopus minutus Petronia superciliaris Columba guinea Anthus cinnamomeus Anthus vaalensis Anthus leucophrys Anthus lineiventris Charadrius hiaticula Pluvialis squatarola	0.14  Reporting rate  21.38  9.10  4.00  19.17  44.00  0.28  15.72  8.55  24.00  3.45  0.14  4.00  6.07  42.76  19.03  6.48  0.55  0.28  4.41  0.55  0.41  0.14
Oriole, Eurasian Golden Osprey, Osprey  Species Ostrich, Common Owl, Barn Owl, Marsh Owlet, Pearl-spotted Oxpecker, Red-billed Painted-snipe, Greater Palm-swift, African Paradise-flycatcher, African Paradise-whydah, Long-tailed Parrot, Meyer's Pelican, Pink-backed Penduline-tit, Cape Petronia, Yellow-throated Pipit, African Pipit, Buffy Pipit, Bushveld Pipit, Long-billed Pipit, Icong-billed Pipit, Striped Plover, Common Ringed Plover, Grey Plover, Kittlitz's	Pandion haliaetus  Taxonomic name  Struthio camelus  Tyto alba  Asio capensis  Glaucidium perlatum  Buphagus erythrorhynchus  Rostratula benghalensis  Cypsiurus parvus  Terpsiphone viridis  Vidua paradisaea  Poicephalus meyeri  Pelecanus rufescens  Anthoscopus minutus  Petronia superciliaris  Columba guinea  Anthus cinnamomeus  Anthus vaalensis  Anthus similis  Anthus leucophrys  Anthus lineiventris  Charadrius pecuarius	0.14  Reporting rate  21.38  9.10  4.00  19.17  44.00  0.28  15.72  8.55  24.00  3.45  0.14  4.00  6.07  42.76  19.03  6.48  0.55  0.28  4.41  0.55  0.41  0.14  2.62
Oriole, Eurasian Golden Osprey, Osprey  Species Ostrich, Common Owl, Barn Owl, Marsh Owlet, Pearl-spotted Oxpecker, Red-billed Painted-snipe, Greater Palm-swift, African Paradise-flycatcher, African Paradise-whydah, Long-tailed Parrot, Meyer's Pelican, Pink-backed Penduline-tit, Cape Petronia, Yellow-throated Pigeon, Speckled Pipit, African Pipit, Buffy Pipit, Bushveld Pipit, Long-billed Pipit, Striped Plover, Common Ringed Plover, Grey	Pandion haliaetus  Taxonomic name Struthio camelus Tyto alba Asio capensis Glaucidium perlatum Buphagus erythrorhynchus Rostratula benghalensis Cypsiurus parvus Terpsiphone viridis Vidua paradisaea Poicephalus meyeri Pelecanus rufescens Anthoscopus minutus Petronia superciliaris Columba guinea Anthus cinnamomeus Anthus vaalensis Anthus leucophrys Anthus lineiventris Charadrius hiaticula Pluvialis squatarola	0.14  Reporting rate  21.38  9.10  4.00  19.17  44.00  0.28  15.72  8.55  24.00  3.45  0.14  4.00  6.07  42.76  19.03  6.48  0.55  0.28  4.41  0.55  0.41  0.14

	Matta and thus white also	2.45
Pochard, Southern	Netta erythrophthalma	3.45
Pratincole, Black-winged	Glareola nordmanni	0.69
Prinia, Black-chested	Prinia flavicans	42.48
Prinia, Tawny-flanked	Prinia subflava	15.59
Puffback, Black-backed	Dryoscopus cubla	19.72
Pygmy-Kingfisher, African	Ispidina picta	0.28
Pytilia, Green-winged	Pytilia melba	37.93
Quail, Common	Coturnix coturnix	3.86
Quail, Harlequin	Coturnix delegorguei	3.17
Quailfinch, African	Ortygospiza atricollis	19.86
Quelea, Red-billed	Quelea quelea	35.72
Reed-warbler, African	Acrocephalus baeticatus	1.24
Robin-chat, Cape	Cossypha caffra	3.72
Robin-chat, White-throated	Cossypha humeralis	16.55
Rock-thrush, Short-toed	Monticola brevipes	11.45
Roller, European	Coracias garrulus	7.03
Roller, Lilac-breasted	Coracias caudatus	37.24
Roller, Purple	Coracias naevius	21.38
Ruff, Ruff	Philomachus pugnax	4.28
Rush-warbler, Little	Bradypterus baboecala	0.83
Sandgrouse, Burchell's	Pterocles burchelli	1.79
Sandgrouse, Double-banded	Pterocles bicinctus	12.69
Sandgrouse, Namaqua	Pterocles namaqua	1.66
Sandgrouse, Yellow-throated	Pterocles gutturalis	11.17
Sandpiper, Common	Actitis hypoleucos	3.45
Sandpiper, Curlew	Calidris ferruginea	0.55
Sandpiper, Green	Tringa ochropus	0.14
Sandpiper, Marsh	Tringa stagnatilis	1.66
Sandpiper, Wood	Tringa glareola	16.69
Scimitarbill, Common	Rhinopomastus cyanomelas	11.59
Scops-owl, African	Otus senegalensis	2.21
Scops-owl, Southern White-faced	Ptilopsus granti	3.45
Scrub-robin, Kalahari	Cercotrichas paena	41.52
Species	Taxonomic name	Reporting rate
Scrub-robin, White-browed	Cercotrichas leucophrys	37.24
Secretarybird, Secretarybird	Sagittarius serpentarius	4.69
Seedeater, Streaky-headed	Crithagra gularis	1.24
Shelduck, South African	Tadorna cana	14.21
Shikra, Shikra	Accipiter badius	1.66
Shoveler, Cape	Anas smithii	1.66
Shrike, Crimson-breasted	Laniarius atrococcineus	69.10
Shrike, Lesser Grey	Lanius minor	27.45
Shrike, Magpie	Corvinella melanoleuca	40.00
Shrike, Magpie (Northern Long-tailed)	Urolestes melanoleucus	0.14
Shrike, Red-backed	Lanius collurio	37.38
Shrike, Southern White-crowned	Eurocephalus anguitimens	16.97
Snrike, Southern White-crowned  Snake-eagle, Black-chested	Circaetus pectoralis	21.66
<b>y</b> .	Circaetus cinereus	9.24
Snake-eagle, Brown	Passer melanurus	16.97
Sparrow, Cape	Passer motitensis	9.79
Sparrow, House	Passer domesticus	18.34
Sparrow, Southern Cray headed	Passer diffusus	62.34
Sparrow, Southern Grey-headed	Accipiter melanoleucus	0.28
Sparrowhawk, Black	Accipiter minullus	1.24
Sparrowhawk, Little	Accipiter minulius  Accipiter ovampensis	
Sparrowhawk, Ovambo	Eremopterix leucotis	0.41 8.00
Sparrowlark, Chestnut-backed		
Sparrowlark, Grey-backed	Eremopterix verticalis	1.38

Sparrow-weaver, White-browed	Plocepasser mahali	48.55
Spoonbill, African	Platalea alba	10.62
Spurfowl, Natal	Pternistis natalensis	37.38
Spurfowl, Swainson's	Pternistis swainsonii	63.59
Starling, Burchell's	Lamprotornis australis	11.86
Starling, Cape Glossy	Lamprotornis nitens	80.55
Starling, Cape Clossy  Starling, Greater Blue-eared	Lamprotornis chalybaeus	0.41
Starling, Pied	Spreo bicolor	0.97
Starling, Red-winged	Onychognathus morio	11.45
Starling, Violet-backed	Cinnyricinclus leucogaster	14.21
Starling, Wattled	Creatophora cinerea	19.17
Stilt, Black-winged	Himantopus himantopus	13.10
Stint, Little	Calidris minuta	4.14
Stonechat, African	Saxicola torquatus	5.52
Stork, Abdim's	Ciconia abdimii	1.79
Stork, Black	Ciconia nigra	1.24
Stork, Marabou	Leptoptilos crumeniferus	4.28
Stork, White	Ciconia ciconia	4.28
Stork, Yellow-billed	Mycteria ibis	1.10
Sunbird, Amethyst	Chalcomitra amethystina	4.97
Sunbird, Marico	Cinnyris mariquensis	27.59
Sunbird, White-bellied	Cinnyris talatala	26.48
Swallow, Barn	Hirundo rustica	34.62
Swallow, Greater Striped	Hirundo cucullata	18.48
Swallow, Lesser Striped	Hirundo abyssinica	24.14
Swallow, Pearl-breasted	Hirundo dimidiata	2.07
Swallow, Red-breasted	Hirundo semirufa	26.21
Swallow, White-throated	Hirundo albigularis	2.76
Swamphen, African Purple	Porphyrio madagascariensis	0.97
Swamp-warbler, Lesser	Acrocephalus gracilirostris	1.79
Swift, African Black	Apus barbatus	2.62
•	T1	0.44
Swift, Alpine	Tachymarptis melba	0.14
Swift, Alpine Swift, Common	Apus apus	3.59
Swift, Common	1	
Swift, Common Swift, Horus	Apus apus Apus horus	3.59 0.83 <b>Reporting</b>
Swift, Common Swift, Horus Species	Apus apus Apus horus Taxonomic name	3.59 0.83 Reporting rate
Swift, Common Swift, Horus  Species Swift, Little	Apus apus Apus horus  Taxonomic name Apus affinis	3.59 0.83 Reporting rate 19.86
Swift, Common Swift, Horus  Species Swift, Little Swift, White-rumped	Apus apus Apus horus  Taxonomic name Apus affinis Apus caffer	3.59 0.83 Reporting rate 19.86 21.52
Swift, Common Swift, Horus  Species Swift, Little Swift, White-rumped Tchagra, Black-crowned	Apus apus Apus horus  Taxonomic name Apus affinis Apus caffer Tchagra senegalus	3.59 0.83 Reporting rate 19.86 21.52 7.17
Swift, Common Swift, Horus  Species Swift, Little Swift, White-rumped Tchagra, Black-crowned Tchagra, Brown-crowned	Apus apus Apus horus  Taxonomic name Apus affinis Apus caffer Tchagra senegalus Tchagra australis	3.59 0.83 Reporting rate 19.86 21.52 7.17 39.31
Swift, Common Swift, Horus  Species Swift, Little Swift, White-rumped Tchagra, Black-crowned Tchagra, Brown-crowned Teal, Cape	Apus apus Apus horus  Taxonomic name Apus affinis Apus caffer Tchagra senegalus Tchagra australis Anas capensis	3.59 0.83 Reporting rate 19.86 21.52 7.17 39.31 1.79
Swift, Common Swift, Horus  Species Swift, Little Swift, White-rumped Tchagra, Black-crowned Tchagra, Brown-crowned Teal, Cape Teal, Hottentot	Apus apus Apus horus  Taxonomic name Apus affinis Apus caffer Tchagra senegalus Tchagra australis Anas capensis Anas hottentota	3.59 0.83  Reporting rate 19.86 21.52 7.17 39.31 1.79 0.55
Swift, Common Swift, Horus  Species Swift, Little Swift, White-rumped Tchagra, Black-crowned Tchagra, Brown-crowned Teal, Cape Teal, Hottentot Teal, Red-billed	Apus apus Apus horus  Taxonomic name Apus affinis Apus caffer Tchagra senegalus Tchagra australis Anas capensis Anas hottentota Anas erythrorhyncha	3.59 0.83 Reporting rate 19.86 21.52 7.17 39.31 1.79 0.55 23.03
Swift, Common Swift, Horus  Species Swift, Little Swift, White-rumped Tchagra, Black-crowned Tchagra, Brown-crowned Teal, Cape Teal, Hottentot Teal, Red-billed Tern, Whiskered	Apus apus Apus horus  Taxonomic name Apus affinis Apus caffer Tchagra senegalus Tchagra australis Anas capensis Anas hottentota Anas erythrorhyncha Chlidonias hybrida	3.59 0.83  Reporting rate 19.86 21.52 7.17 39.31 1.79 0.55 23.03 0.41
Swift, Common Swift, Horus  Species Swift, Little Swift, White-rumped Tchagra, Black-crowned Tchagra, Brown-crowned Teal, Cape Teal, Hottentot Teal, Red-billed Tern, Whiskered Tern, White-winged	Apus apus Apus horus  Taxonomic name Apus affinis Apus caffer Tchagra senegalus Tchagra australis Anas capensis Anas hottentota Anas erythrorhyncha Chlidonias hybrida Chlidonias leucopterus	3.59 0.83  Reporting rate 19.86 21.52 7.17 39.31 1.79 0.55 23.03 0.41 1.66
Swift, Common Swift, Horus  Species Swift, Little Swift, White-rumped Tchagra, Black-crowned Tchagra, Brown-crowned Teal, Cape Teal, Hottentot Teal, Red-billed Tern, Whiskered Tern, White-winged Thick-knee, Spotted	Apus apus Apus horus  Taxonomic name Apus affinis Apus caffer Tchagra senegalus Tchagra australis Anas capensis Anas hottentota Anas erythrorhyncha Chlidonias hybrida Chlidonias leucopterus Burhinus capensis	3.59 0.83  Reporting rate 19.86 21.52 7.17 39.31 1.79 0.55 23.03 0.41 1.66 26.21
Swift, Common Swift, Horus  Species Swift, Little Swift, White-rumped Tchagra, Black-crowned Tchagra, Brown-crowned Teal, Cape Teal, Hottentot Teal, Red-billed Tern, Whiskered Tern, White-winged Thick-knee, Spotted Thrush, Groundscraper	Apus apus Apus horus  Taxonomic name Apus affinis Apus caffer Tchagra senegalus Tchagra australis Anas capensis Anas hottentota Anas erythrorhyncha Chlidonias hybrida Chlidonias leucopterus Burhinus capensis Psophocichla litsipsirupa	3.59 0.83  Reporting rate 19.86 21.52 7.17 39.31 1.79 0.55 23.03 0.41 1.66 26.21 29.10
Swift, Common Swift, Horus  Species Swift, Little Swift, White-rumped Tchagra, Black-crowned Tchagra, Brown-crowned Teal, Cape Teal, Hottentot Teal, Red-billed Tern, Whiskered Tern, White-winged Thick-knee, Spotted Thrush, Groundscraper Thrush, Karoo	Apus apus Apus horus  Taxonomic name Apus affinis Apus caffer Tchagra senegalus Tchagra australis Anas capensis Anas hottentota Anas erythrorhyncha Chlidonias hybrida Chlidonias leucopterus Burhinus capensis Psophocichla litsipsirupa Turdus smithi	3.59 0.83  Reporting rate 19.86 21.52 7.17 39.31 1.79 0.55 23.03 0.41 1.66 26.21 29.10 6.76
Swift, Common Swift, Horus  Species Swift, Little Swift, White-rumped Tchagra, Black-crowned Tchagra, Brown-crowned Teal, Cape Teal, Hottentot Teal, Red-billed Tern, Whiskered Tern, White-winged Thick-knee, Spotted Thrush, Groundscraper Thrush, Karoo Thrush, Kurrichane	Apus apus Apus horus  Taxonomic name Apus affinis Apus caffer Tchagra senegalus Tchagra australis Anas capensis Anas hottentota Anas erythrorhyncha Chlidonias hybrida Chlidonias leucopterus Burhinus capensis Psophocichla litsipsirupa Turdus smithi Turdus libonyanus	3.59 0.83  Reporting rate 19.86 21.52 7.17 39.31 1.79 0.55 23.03 0.41 1.66 26.21 29.10 6.76 17.52
Swift, Common Swift, Horus  Species Swift, Little Swift, White-rumped Tchagra, Black-crowned Tchagra, Brown-crowned Teal, Cape Teal, Hottentot Teal, Red-billed Tern, Whiskered Tern, White-winged Thick-knee, Spotted Thrush, Groundscraper Thrush, Karoo Thrush, Kurrichane Thrush, Olive	Apus apus Apus horus  Taxonomic name Apus affinis Apus caffer Tchagra senegalus Tchagra australis Anas capensis Anas hottentota Anas erythrorhyncha Chlidonias hybrida Chlidonias leucopterus Burhinus capensis Psophocichla litsipsirupa Turdus smithi Turdus libonyanus Turdus olivaceus	3.59 0.83  Reporting rate 19.86 21.52 7.17 39.31 1.79 0.55 23.03 0.41 1.66 26.21 29.10 6.76 17.52 0.14
Swift, Common Swift, Horus  Species Swift, Little Swift, White-rumped Tchagra, Black-crowned Tchagra, Brown-crowned Teal, Cape Teal, Hottentot Teal, Red-billed Tern, Whiskered Tern, White-winged Thick-knee, Spotted Thrush, Groundscraper Thrush, Karoo Thrush, Kurrichane Thrush, Olive Tinkerbird, Yellow-fronted	Apus apus Apus horus  Taxonomic name Apus affinis Apus caffer Tchagra senegalus Tchagra australis Anas capensis Anas hottentota Anas erythrorhyncha Chlidonias hybrida Chlidonias leucopterus Burhinus capensis Psophocichla litsipsirupa Turdus smithi Turdus libonyanus Turdus olivaceus Pogoniulus chrysoconus	3.59 0.83  Reporting rate 19.86 21.52 7.17 39.31 1.79 0.55 23.03 0.41 1.66 26.21 29.10 6.76 17.52 0.14 13.38
Swift, Common Swift, Horus  Species Swift, Little Swift, White-rumped Tchagra, Black-crowned Tchagra, Brown-crowned Teal, Cape Teal, Hottentot Teal, Red-billed Tern, Whiskered Tern, White-winged Thick-knee, Spotted Thrush, Groundscraper Thrush, Karoo Thrush, Kurrichane Thrush, Olive Tinkerbird, Yellow-fronted Tit, Ashy	Apus apus Apus horus  Taxonomic name Apus affinis Apus caffer Tchagra senegalus Tchagra australis Anas capensis Anas hottentota Anas erythrorhyncha Chlidonias hybrida Chlidonias leucopterus Burhinus capensis Psophocichla litsipsirupa Turdus smithi Turdus libonyanus Turdus olivaceus Pogoniulus chrysoconus Parus cinerascens	3.59 0.83  Reporting rate 19.86 21.52 7.17 39.31 1.79 0.55 23.03 0.41 1.66 26.21 29.10 6.76 17.52 0.14 13.38 22.48
Swift, Common Swift, Horus  Species Swift, Little Swift, White-rumped Tchagra, Black-crowned Tchagra, Brown-crowned Teal, Cape Teal, Hottentot Teal, Red-billed Tern, Whiskered Tern, White-winged Thick-knee, Spotted Thrush, Groundscraper Thrush, Karoo Thrush, Kurrichane Thrush, Olive Tinkerbird, Yellow-fronted Tit, Ashy Tit, Southern Black	Apus apus Apus horus  Taxonomic name Apus affinis Apus caffer Tchagra senegalus Tchagra australis Anas capensis Anas hottentota Anas erythrorhyncha Chlidonias hybrida Chlidonias leucopterus Burhinus capensis Psophocichla litsipsirupa Turdus smithi Turdus libonyanus Turdus olivaceus Pogoniulus chrysoconus Parus cinerascens Parus niger	3.59 0.83  Reporting rate 19.86 21.52 7.17 39.31 1.79 0.55 23.03 0.41 1.66 26.21 29.10 6.76 17.52 0.14 13.38 22.48 12.14
Swift, Common Swift, Horus  Species Swift, Little Swift, White-rumped Tchagra, Black-crowned Tchagra, Brown-crowned Teal, Cape Teal, Hottentot Teal, Red-billed Tern, Whiskered Tern, Whiskered Tern, White-winged Thick-knee, Spotted Thrush, Groundscraper Thrush, Karoo Thrush, Kurrichane Thrush, Olive Tinkerbird, Yellow-fronted Tit, Ashy Tit, Southern Black Tit-babbler, Chestnut-vented	Apus apus Apus horus  Taxonomic name Apus affinis Apus caffer Tchagra senegalus Tchagra australis Anas capensis Anas hottentota Anas erythrorhyncha Chlidonias hybrida Chlidonias leucopterus Burhinus capensis Psophocichla litsipsirupa Turdus smithi Turdus libonyanus Turdus olivaceus Pogoniulus chrysoconus Parus cinerascens Parus niger Parisoma subcaeruleum	3.59 0.83  Reporting rate 19.86 21.52 7.17 39.31 1.79 0.55 23.03 0.41 1.66 26.21 29.10 6.76 17.52 0.14 13.38 22.48 12.14 49.79
Swift, Common Swift, Horus  Species Swift, Little Swift, White-rumped Tchagra, Black-crowned Tchagra, Brown-crowned Teal, Cape Teal, Hottentot Teal, Red-billed Tern, Whiskered Tern, White-winged Thick-knee, Spotted Thrush, Groundscraper Thrush, Karoo Thrush, Kurrichane Thrush, Olive Tinkerbird, Yellow-fronted Tit, Ashy Tit, Southern Black Tit-babbler, Chestnut-vented Tit-flycatcher, Grey	Apus apus Apus horus  Taxonomic name Apus affinis Apus caffer Tchagra senegalus Tchagra australis Anas capensis Anas hottentota Anas erythrorhyncha Chlidonias hybrida Chlidonias leucopterus Burhinus capensis Psophocichla litsipsirupa Turdus smithi Turdus libonyanus Turdus olivaceus Pogoniulus chrysoconus Parus cinerascens Parus niger Parisoma subcaeruleum Myioparus plumbeus	3.59 0.83  Reporting rate 19.86 21.52 7.17 39.31 1.79 0.55 23.03 0.41 1.66 26.21 29.10 6.76 17.52 0.14 13.38 22.48 12.14 49.79 5.79
Swift, Common Swift, Horus  Species Swift, Little Swift, White-rumped Tchagra, Black-crowned Tchagra, Brown-crowned Teal, Cape Teal, Hottentot Teal, Red-billed Tern, White-winged Thick-knee, Spotted Thrush, Groundscraper Thrush, Karoo Thrush, Kurrichane Thrush, Olive Tinkerbird, Yellow-fronted Tit, Ashy Tit, Southern Black Tit-babbler, Chestnut-vented Tit-flycatcher, Grey Turnstone, Ruddy	Apus apus Apus horus  Taxonomic name Apus affinis Apus caffer Tchagra senegalus Tchagra australis Anas capensis Anas hottentota Anas erythrorhyncha Chlidonias hybrida Chlidonias leucopterus Burhinus capensis Psophocichla litsipsirupa Turdus smithi Turdus libonyanus Turdus olivaceus Pogoniulus chrysoconus Parus cinerascens Parus niger Parisoma subcaeruleum Myioparus plumbeus Arenaria interpres	3.59 0.83  Reporting rate 19.86 21.52 7.17 39.31 1.79 0.55 23.03 0.41 1.66 26.21 29.10 6.76 17.52 0.14 13.38 22.48 12.14 49.79 5.79 0.14
Swift, Common Swift, Horus  Species Swift, Little Swift, White-rumped Tchagra, Black-crowned Tchagra, Brown-crowned Teal, Cape Teal, Hottentot Teal, Red-billed Tern, Whiskered Tern, White-winged Thick-knee, Spotted Thrush, Groundscraper Thrush, Karoo Thrush, Kurrichane Thrush, Olive Tinkerbird, Yellow-fronted Tit, Ashy Tit, Southern Black Tit-flycatcher, Grey Turnstone, Ruddy Turtle-dove, Cape	Apus apus Apus horus  Taxonomic name Apus affinis Apus caffer Tchagra senegalus Tchagra australis Anas capensis Anas hottentota Anas erythrorhyncha Chlidonias hybrida Chlidonias leucopterus Burhinus capensis Psophocichla litsipsirupa Turdus smithi Turdus libonyanus Turdus olivaceus Pogoniulus chrysoconus Parus cinerascens Parus niger Parisoma subcaeruleum Myioparus plumbeus Arenaria interpres Streptopelia capicola	3.59 0.83  Reporting rate 19.86 21.52 7.17 39.31 1.79 0.55 23.03 0.41 1.66 26.21 29.10 6.76 17.52 0.14 13.38 22.48 12.14 49.79 5.79 0.14 81.93
Swift, Common Swift, Horus  Species Swift, Little Swift, White-rumped Tchagra, Black-crowned Tchagra, Brown-crowned Teal, Cape Teal, Hottentot Teal, Red-billed Tern, White-winged Thick-knee, Spotted Thrush, Groundscraper Thrush, Karoo Thrush, Kurrichane Thrush, Olive Tinkerbird, Yellow-fronted Tit, Ashy Tit, Southern Black Tit-babbler, Chestnut-vented Tit-flycatcher, Grey Turnstone, Ruddy	Apus apus Apus horus  Taxonomic name Apus affinis Apus caffer Tchagra senegalus Tchagra australis Anas capensis Anas hottentota Anas erythrorhyncha Chlidonias hybrida Chlidonias leucopterus Burhinus capensis Psophocichla litsipsirupa Turdus smithi Turdus libonyanus Turdus olivaceus Pogoniulus chrysoconus Parus cinerascens Parus niger Parisoma subcaeruleum Myioparus plumbeus Arenaria interpres	3.59 0.83  Reporting rate 19.86 21.52 7.17 39.31 1.79 0.55 23.03 0.41 1.66 26.21 29.10 6.76 17.52 0.14 13.38 22.48 12.14 49.79 5.79 0.14

Vulture, White-backed	Gyps africanus	12.14
Wagtail, African Pied	Motacilla aguimp	0.97
Wagtail, Cape	Motacilla capensis	10.62
Warbler, Garden	Sylvia borin	0.41
Warbler, Icterine	Hippolais icterina	2.07
Warbler, Marsh	Acrocephalus palustris	0.69
Warbler, Olive-tree	Hippolais olivetorum	1.52
Warbler, Sedge	Acrocephalus schoenobaenus	0.28
Warbler, Willow	Phylloscopus trochilus	9.66
Waxbill, Black-faced	Estrilda erythronotos	23.17
Waxbill, Blue	Uraeginthus angolensis	73.10
Waxbill, Common	Estrilda astrild	6.21
Waxbill, Orange-breasted	Amandava subflava	0.28
Waxbill, Violet-eared	Granatina granatina	31.17
Weaver, Cape	Ploceus capensis	0.41
Weaver, Red-headed	Anaplectes rubriceps	2.21
Weaver, Sociable	Philetairus socius	2.76
Weaver, Village	Ploceus cucullatus	9.52
Wheatear, Capped	Oenanthe pileata	4.69
Wheatear, Mountain	Oenanthe monticola	0.28
White-eye, Cape	Zosterops virens	15.45
White-eye, Orange River	Zosterops pallidus	0.28
Whitethroat, Common	Sylvia communis	0.97
Whydah, Pin-tailed	Vidua macroura	8.55
Whydah, Shaft-tailed	Vidua regia	24.14
Widowbird, Long-tailed	Euplectes progne	6.90
Widowbird, Red-collared	Euplectes ardens	0.28
Widowbird, White-winged	Euplectes albonotatus	11.17
Wood-dove, Emerald-spotted	Turtur chalcospilos	11.59
Wood-hoopoe, Green	Phoeniculus purpureus	21.24
Woodpecker, Bearded	Dendropicos namaquus	12.97
Woodpecker, Bennett's	Campethera bennettii	2.34
Woodpecker, Cardinal	Dendropicos fuscescens	13.24
Woodpecker, Golden-tailed	Campethera abingoni	10.21
Wren-warbler, Barred	Calamonastes fasciolatus	27.45

**APPENDIX 3: IMPACT ASSESSMENT METHODOLOGY** 

# 1.1 Methodology for impact assessment

The assessment of the significance of impacts for a proposed development is by its nature, a matter of judgement. To deal with the uncertainty associated with judgement and ensure repeatable results, Aurecon rates impacts using a standardised and internationally recognised methodology adhering to ISO 14001 and World Bank/IFC requirements.

## 1.1.1 Consequence Criteria

For each predicted impact, criteria are applied to establish the significance of the impact based on likelihood and consequence, both without mitigation being applied and with the most effective mitigation measure(s) in place.

The criteria that contribute to the consequence of the impact are <u>intensity</u> (the degree to which predevelopment conditions are changed), which also includes the <u>type of impact</u> (being either a positive or negative impact); the <u>duration</u> (length of time that the impact will continue); and the <u>extent</u> (spatial scale) of the impact. The sensitivity of the receiving environment and/or sensitive receptors is incorporated into the

consideration of consequence by appropriately adjusting the thresholds or scales of the intensity, duration and extent criteria, based on expert knowledge. For each impact, the specialist applies professional judgement to ascribe a numerical rating for each criterion according to the examples provided in **Table**,

Table and **Table** below.

**Table 1: Definition of Intensity ratings** 

	Criteria	
Rating	Negative impacts (-)	Positive impacts (+)
Very high (-/+ 4)	Very high degree of damage to natural or social systems or resources. These processes or resources may restore to their pre-project condition over very long periods of time (more than a typical human life time).	Great improvement to ecosystem or social processes and services or resources.
High (-/+ 3)	High degree damage to natural or social system components, species or resources.	Intense positive benefits for natural or social systems or resources.
Moderate (-/+ 2)	Moderate damage to natural or social system components, species or resources.	Average, on-going positive benefits for natural or social systems or resources.
Low (-/+ 1)	Minor damage to natural or social system components, species or resources. Likely to recover over time. Ecosystems and valuable social processes not affected.	Low positive impacts on natural or social systems or resources.
Negligible (0)	Negligible damage to individual components of natural or social systems or resources, such that it is hardly noticeable.	Limited low-level benefits to natural or social systems or resources.

**Table 2: Definition of Duration ratings** 

Rating	Criteria
2	Long-term: The impact will continue for 6-15 years.
1	Medium-term: The impact will continue for 2-5 years.
0	Short-term: The impact will continue for between 1 month and 2 years.

**Table 3: Definition of Extent ratings** 

	Rating	Criteria				
--	--------	----------	--	--	--	--

2	Regional: The impact will affect the entire region
1	Local: The impact will extend across the site and to nearby properties.
0	Site specific: The impact will be limited to the site or immediate area.

The consequence is then established using the formula:

### Consequence = type x (intensity + duration + extent)

Depending on the numerical result, the impact's consequence would be defined as either extremely, highly, moderately or slightly detrimental; or neutral; or slightly, moderately, highly or extremely beneficial. These categories are provided in **Table** below:

**Table 4: Application of Consequence ratings** 

Rating	Significance rating
-8	Extremely detrimental
-7 to -6	Highly detrimental
-5 to -4	Moderately detrimental
-3 to -2	Slightly detrimental
-1 to 1	Negligible
2 to 3	Slightly beneficial
4 to 5	Moderately beneficial
6 to 7	Highly beneficial
8	Extremely beneficial

### 1.1.2 Significance criteria

To determine the significance of an impact, the **probability** (or likelihood) of that impact occurring is also taken into account. In assigning probability the specialist takes into account the likelihood of occurrence but also takes cognisance of uncertainty and detectability of the impact. The most suitable numerical rating for probability is selected from

Table below:

**Table 5: Definition of Probability ratings** 

Rating	Criteria	
4	Certain/ Definite: There are sound scientific reasons to expect that the impact will definitely occur.	
3	Very likely: It is most likely that the impact will occur.	
2	Fairly likely: This impact has occurred numerous times here or elsewhere in a similar environment and with a similar type of development and could very conceivably occur.	
1	Unlikely: This impact has not happened yet but could happen.	

very unlikely: The impact is expected never to happen or has a very low chance of occurring.	0	Very unlikely: The impact is expected never to happen or has a very low chance of occurring.
--	---	--

The significance is then established using the following equation:

### Significance = consequence<sup>1</sup> x probability

Depending on the numerical result of this calculation, the impact would fall into a significance category of negligible, minor, moderate or major, and the type would be either positive or negative. Examples of these categories are provided in **Table**:

Table 6: Application of significance ratings

Rating	Significance rating	
-4	Very high - negative	
-3	High - negative	
-2	Moderate - negative	
-1	Low - negative	
0	Very low	
1	Low - positive	
2	Moderate - positive	
3	High - positive	
4	Very high - positive	

### 1.1.3 Confidence rating

Once the significance of an impact occurring without mitigation has been established, the same impacts will be assigned ratings after the proposed mitigation has been implemented.

Although these measures may not totally eliminate subjectivity, they provide an explicit context within which to review the assessment of impacts. The specialists appointed to contribute to this impact assessment have empirical knowledge of their respective fields and are thus able to comment on the confidence they have in their findings based on the availability of data and the certainty of their findings. As with all studies it is not possible to be 100% certain of all facts, and for this reason a standard "degree of certainty" scale (**Table**). The level of detail for specialist studies is determined according to the degree of certainty required for decision-making. The impacts are discussed in terms of affected parties or environmental components.

**Table 7: Definition of Confidence ratings** 

Rating	Criteria
Low	Judgement is based on intuition and there some major assumptions used in assessing the impact may prove to be untrue.

The term consequence is used in this methodology instead of magnitude (as included in the definition of "significant impact" in GNR 982. Furthermore, the specialists themselves translate their subjective judgements into numerical ratings to determine the significance score. As this "translation" is undertaken by the specialists themselves, it is asserted that outcomes will be accurately interpreted.

Final Bird Impact Assessment Study: Botswana-South Africa (BOSA) Transmission Interconnection Project

Medium	Determination is based on common sense and general knowledge. The assumptions made, whilst having a degree of uncertainty, are fairly robust.	
High	Substantive supportive data or evidence exists to verify the assessment.	

### **APPENDIX 4: ESKOM MITIGATION GUIDELINES**



Title: UTILIZATION OF BIRD FLIGHT

DIVERTERS ON ESKOM OVERHEAD LINES

Unique Identifier:

240-93563150

Alternative Reference Number: n/a

Area of Applicability:

Distribution

Documentation Type:

Technical Bulletin

Revision:

Total Pages:

Next Review Date:

n/a

Disclosure Classification:

Controlled Disclosure

Compiled by

**Functional Responsibility** 

Authorized by

Riaz Vajeth

Zane Evan

**Electrical Engineer** 

22/06/2015

**Bharat Haridass** 

Date:

Senior Consultant

Date:

Line Engineering Manager

PCM Reference: 240-53458961 Perform Line Engineering SCOT Study Committee Number/Name: Overhead Lines

Document Classification: Controlled Disclosure

UTILIZATION OF BIRD FLIGHT DIVERTERS ON ESKOM OVERHEAD LINES

Unique Identifier: 240-93563150

1

Revision:

Page: 2 of 6

### Content

		Pa	ige
Re	ision histor	ry	3
1.	Introduction	on	3
2.	Materials	to be used	3
	2.1 Size	e, Colour and Weight	3
		lication for use on Eskom Networks	
3.	Testing		4
4	Bird Flight	t Diverters to be used on Eskom Lines (Mitigating Devices)	4
		oper Type Diverter	
		an / Spiral Flight Diverter	
5.	Installing I	Bird Flight Diverters	5
		Lines	
		Lines	
Fig	ures		
Fig	ure 1: Flap	per Type Bird Flight Diverter	4
		n / Spiral Bird Flight Diverter	
_		cing of Bird Flight Diverters for MV Lines	
-		cing of Rird Flight Diverters for HV Lines	

### ESKOM COPYRIGHT PROTECTED

Document Classification: Controlled Disclosure

UTILIZATION OF BIRD FLIGHT DIVERTERS ON ESKOM

OVERHEAD LINES

Unique Identifier: 240-93563150

Revision:

Page: 3 of 6

### Revision history

This revision cancels and replaces document number 09 TB - 01.

Date	Rev	Compiler	Remarks
June 2015	1	Zane Evan	This TB replaces 09 TB – 01 and is in the new format.

### 1. Introduction

A bird collision incident happens when a bird physically strikes either the overhead conductor or the overhead ground wire of a power line. In the case of transmission lines, the overhead ground wire is usually involved. It is generally accepted that birds usually avoid the highly visible bundled conductors but often fail to see the thin ground wire. In South Africa, bird collisions with Transmission lines are a major form of unnatural mortality among several threatened species.

Various line marking devices have been developed in the past. The designs of the devices have largely been through the Research and Development of the Manufacturers. This document provides the basic requirements to be adhered to by the bird diverter / flapper manufacturers and outlines products that are acceptable for use on Eskom power lines.

This document is applicable to distribution lines. A transmission guideline to mitigate against bird collisions may be found in document: TRANSMISSION BIRD COLLISION PREVENTION GUIDELINE tgl41-335.

#### 2. Materials to be used

- Steel components must be stainless steel grade 304
- Plastic components must be UV stable high impacted PVC.
- Connections between moving parts must be re-enforced with stainless steel grommets

### 2.1 Size, Colour and Weight

Specifications with regards to the size, colour and weight of the supplied bird flight diverter should comply with the criteria set out below:

- The markers should present an effective visual area of not less than 200 cm<sup>2</sup>.
- It would be advantageous if the device could extend both above and below the conductor or shield wire
- The markers shall not pose a transverse wind surface area greater than 200 cm<sup>2</sup>.
- The colour of the markers must be in contrast with the surrounding area i.e. yellow, white and black and may be manufactured with reflective materials. Reflective stickers will not be permitted.
- The addition of luminescence or fluorescence or solar powered LEDs, for the prevention of night collisions. The glow must be visible throughout the night, especially for early morning bird movements.
- The weight of the device shall not exceed 500g (entire device including the clamping mechanism).
- Movement of the device may be one directional. Multi directional devices must be engineered to be
  able to cope with the movement and must be prevented from becoming entangled in its own
  mechanism or resting on top of the conductor.

### **ESKOM COPYRIGHT PROTECTED**

Page:

4 of 6

**Document Classification: Controlled Disclosure** 

UTILIZATION OF BIRD FLIGHT DIVERTERS ON ESKOM Unique Identifier: 240-93563150

OVERHEAD LINES Revision: 1

### 2.2 Application for use on Eskom Networks

- The device clamping mechanism must not allow any movement at all once installed on the conductor e.g. rotational around conductor, gravitation to another position along the conductor, etc.
- The device may not damage the conductor onto which it is placed.
- The device may not cause corona.
- Devices which make use of a flapper attached to a clamp, the flapper sections must not be able to flip up over the clamp and conductor.
- Connector part mechanisms must be burr free.
- The device must be applied with a live line link stick for MV lines.
- The device must be removable with a live line link stick for MV lines.

#### 3. Testing

The bird flapper should undergo the following type tests before it is used on Eskom networks:

- Pull down test (spirally moving along the conductor) for squirrel and hare conductor.
- Testing for radio interference at 27 kV on fox conductor.
- Testing for corona at 27 kV on fox conductor.
- Salt fog test for 1000 hours.
- Wind simulation test must pass a 500 hour test.
- Test to confirm UV stability.

Test certificates will be required for tender submissions or LAP evaluation.

### 4. Bird Flight Diverters to be used on Eskom Lines (Mitigating Devices)

The following two flight diverters (mitigating devices) have been successfully installed on Eskom power lines.

### 4.1 Flapper Type Diverter



Figure 1: Flapper Type Bird Flight Diverter

### Buyers guide number DDT 3053

The flapper was first installed live line on an Eskom line in the North-West region in conjunction with EWT and proved very successful as a mitigating device over the years on MV lines.

### ESKOM COPYRIGHT PROTECTED

Document Classification: Controlled Disclosure

UTILIZATION OF BIRD FLIGHT DIVERTERS ON ESKOM Unique Identifier: 240-93563150

OVERHEAD LINES Revision:

Page: From field experience and the testing of the flapper it was decided at the Envirotech work group meeting that this flapper can be used on conductors ranging from 6 mm to 24 mm on ACSR, AAAC conductors and shield

5 of 6

The flapper can be attached with a link stick and a standard attachment or by hand from a bucket live line or under dead conditions. It is best suited for application on MV lines.

### Swan / Spiral Flight Diverter




Figure 2: Swan / Spiral Bird Flight Diverter

### Buyers guide number DDT 3107

The flight diverter has been used successfully in many places around the world and has been installed on a line in the North- West OU in conjunction with EWT and proved very successful as a mitigating device. The device is supplied in the colours white and grey. This device is best suited for installation on HV lines. Caution to be exercised when installed in areas of high snow loading. Other alternatives are presently being piloted to address installation of bird flight diverters in high snow loading areas.

#### Installing Bird Flight Diverters 5.

#### 5.1 **MV Lines**

- Spacing of the bird diverters are to be 5m apart alternating on each phase, for single phase lines the colours would alternate 5m apart on the two lines.
- The flight diverters are to be installed with alternating colours.

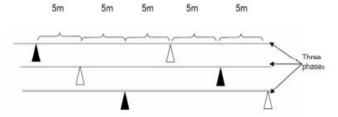


Figure 3: Spacing of Bird Flight Diverters for MV Lines

### **ESKOM COPYRIGHT PROTECTED**

Document Classification: Controlled Disclosure

UTILIZATION OF BIRD FLIGHT DIVERTERS ON ESKOM Unique Identifier: 240-93563150
OVERHEAD LINES

Revision: 1
Page: 6 of 6

### 5.2 HV Lines

To be installed on both shield wires, staggered (where applicable) or

- To be installed on single shield wire at 10 metre intervals and with alternating colours.
- To be installed only on 60% of the span and in the middle of the span. E.g. A typical 765 kV line span is 450m in length. Bird flight diverters are therefore required to be installed symmetrically from midspan for 270m (as indicated in Figure 4) or as otherwise stipulated in the environmental impact assessment.
- Bird diverters to be installed at 10 metre intervals on each shield wire and with alternating colours on each side (as per sketch below).

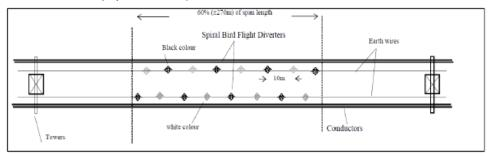


Figure 4: Spacing of Bird Flight Diverters for HV Lines

### **ESKOM COPYRIGHT PROTECTED**